STAFF REPORT **C07**

Α	1	06/21/18
		PRC 6798.1
S	1	S. Avila

AMENDMENT OF LEASE AND REVISION OF RENT

LESSEE:

Lee M. Chesnut, Trustee of the Chesnut Family Trust dated February 2, 1994

AREA, LAND TYPE, AND LOCATION:

Sovereign land in Lake Tahoe, adjacent to 5500 West Lake Boulevard, near Homewood, Placer County.

AUTHORIZED USE:

Continued use and maintenance of an existing pier, boat lift, and two mooring buoys.

LEASE TERM:

10 years, beginning August 1, 2013.

CONSIDERATION:

This lease provides that the Commission may modify the rent periodically during the lease term. Pursuant to this provision, staff reviewed the rent under this lease and recommends that rent be revised from \$2,027 per year to \$1,493 per year, effective August 1, 2018.

PROPOSED AMENDMENT:

Amend the lease to replace the existing Exhibit A, Land Description, and Exhibit B, Site and Location Map, with the attached Exhibit A, Land Description, and Exhibit B, Site and Location Map (for reference purposes only). All other terms and conditions of the lease shall remain in effect without amendment.

STAFF ANALYSIS AND RECOMMENDATION:

Authority:

Public Resources Code sections 6005, 6216, 6301, 6501.1, 6503, and 6503.5; California Code of Regulations, title 2, sections 2000 and 2003.

STAFF REPORT NO. COT (CONT'D)

Public Trust and the State's Best Interests Analysis:

On December 2, 2013, the Commission authorized a General Lease – Recreational Use to Lee M. Chesnut, Trustee of the Chesnut Family Trust dated February 2, 1994, for a term of 10 years beginning August 1, 2013 (Item C02, December 2, 2013). The lease will expire on July 31, 2023.

Staff conducted the rent review called for in the lease and recommends the rent be revised from \$2,027 per year to \$1,493 per year based on changes to the lease (impact) area for the pier. Staff also recommends the lease be amended to reflect the new reduced lease area.

The lease does not alienate the State's fee simple interest or permanently impair public rights. The recommended action will not substantially interfere with the Public Trust needs at this location, at this time, and for the foreseeable term of the lease. For these reasons, staff recommends finding the proposed action is in the best interests of the State.

OTHER PERTINENT INFORMATION:

- 1. This action is consistent with Strategy 2.2 of the Commission's Strategic Plan to ensure timely receipt of revenues and royalties from the use and development of State lands and minerals.
- 2. Amendment of the lease to make an adjustment in the lease area and approving the revision of rent are not projects as defined by the California Environmental Quality Act because they are administrative actions that will not result in direct or indirect physical changes in the environment.

Authority: Public Resources Code section 21065 and California Code of Regulations, title 14, section 15378, subdivision (b)(5).

EXHIBITS:

- A. Land Description
- B. Site and Location Map

RECOMMENDED ACTION:

It is recommended that the Commission:

PUBLIC TRUST AND STATE'S BEST INTERESTS:

Find that the proposed amendment of Lease No. PRC 6798.1 will not substantially interfere with the Public Trust needs and values at this location, at this time, and for the foreseeable term of the lease; is consistent with the common law Public Trust Doctrine; and is in the best interests of the State.

STAFF REPORT NO. COT (CONT'D)

AUTHORIZATION:

- 1. Authorize the amendment of Lease No. PRC 6798.1, a General Lease Recreational Use, effective August 1, 2018, to replace the existing Exhibit A, Land Description, and Exhibit B, Site and Location Map, with the attached Exhibit A, Land Description, and Exhibit B, Site and Location Map (for reference purposes only).
- 2. Approve the revision of rent for Lease No. PRC 6798.1 from \$2,027 per year to \$1,493 per year, effective August 1, 2018.

EXHIBIT A

PRC 6798.1

LAND DESCRIPTION

Three parcels of submerged lands situate in the bed of Lake Tahoe, lying adjacent to Lot 1 of fractional Section 12, Township 14 North, Range 16 East, M.D.B.&M., as shown on Official Government Township Plat approved January 17, 1866, County of Placer, State of California, more particularly described as follows:

PARCEL 1 – PIER

All those lands underlying an existing pier, catwalk and boat lift lying adjacent to that parcel described in Grant Deed recorded September 24, 2010 as Document Number 2010-0075596-00 in Official Records of said County.

TOGETHER WITH any applicable impact area(s).

EXCEPTING THEREFROM any portion(s) lying landward of elevation 6223 feet LTD on the shoreline of said Lake Tahoe.


PARCEL 2 & 3 - BUOYS

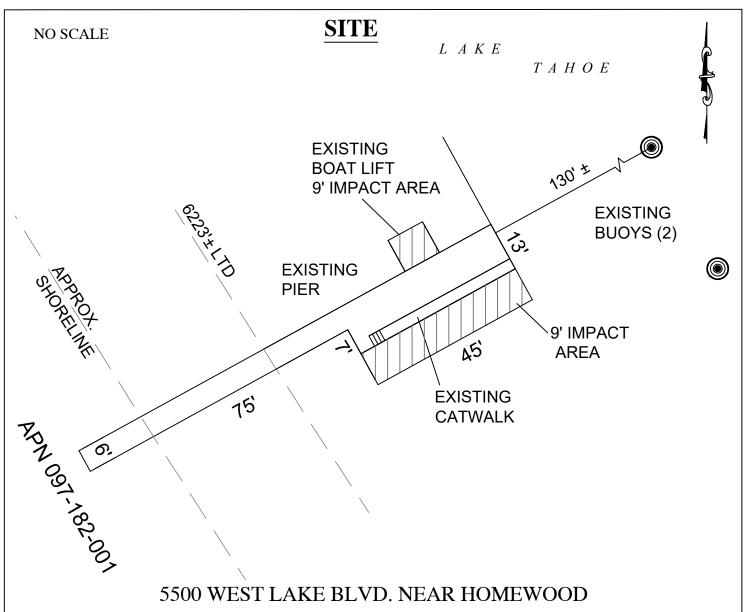
Two circular parcels of land, each being 50 feet in diameter, underlying two existing buoys lying adjacent to that parcel described in Grant Deed recorded September 24, 2010 as Document Number 2010-0075596-00 in Official Records of said County.

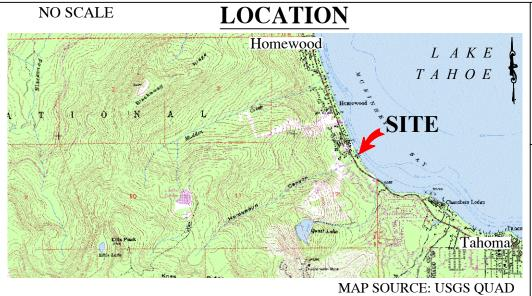
Accompanying plat is hereby made part of this description.

END OF DESCRIPTION

Prepared 3/27/2018 by the California State Lands Commission Boundary Unit.







This Exhibit is solely for purposes of generally defining the lease premises, is based on unverified information provided by the Lessee or other parties and is not intended to be, nor shall it be construed as, a waiver or limitation of any State interest in the subject or any other property.

Exhibit B

PRC 6798.1 CHESNUT FAMILY TRUST APN 097-182-001 GENERAL LEASE -RECREATIONAL USE PLACER COUNTY

