# STAFF REPORT C43

A 7 08/17/17 PRC 8746.1 S 6 J. Holt

### GENERAL LEASE - RECREATIONAL AND PROTECTIVE STRUCTURE USE

### APPLICANT:

DRILL Holdings, LLC

### PROPOSED LEASE:

### AREA, LAND TYPE, AND LOCATION:

Sovereign land in the Sacramento River, adjacent to 3997 Garden Highway, near Sacramento, Sacramento County.

### **AUTHORIZED USE:**

Use and maintenance of an existing floating boat dock, two-pile dolphin, three pilings, gangway, and bank protection in the Sacramento River.

### LEASE TERM:

10 years, beginning May 10, 2017.

#### CONSIDERATION:

Floating boat dock, two-pile dolphin, three pilings, and gangway: \$338 per year, with an annual Consumer Price Index adjustment.

**Bank protection:** The public use and benefit, with the State reserving the right at any time to set a monetary rent if the Commission finds such action to be in the State's best interests.

### SPECIFIC LEASE PROVISIONS:

- 1. Liability insurance in an amount no less than \$1,000,000 per occurrence.
- 2. Lessee agrees and acknowledges hazards associated with sealevel rise may require additional maintenance or protection strategies regarding the improvements on the Lease Premises.

### STAFF ANALYSIS AND RECOMMENDATION:

### **Authority:**

Public Resources Code sections 6005, 6216, 6301, 6501.1, 6503, and 6503.5; California Code of Regulations, title 2, sections 2000 and 2003.

### **Public Trust and State's Best Interests Analysis:**

On May 10, 2007, the Commission authorized a 10-year General Lease – Recreational and Protective Structure Use for an uncovered floating boat dock, appurtenant facilities, and bank protection to Drew Pefferle and Jill Pefferle (<a href="Item C33">Item C33</a>, <a href="May 10, 2007">May 10, 2007</a>). That lease expired on May 9, 2017. On March 29, 2017, the upland property was transferred to DRILL Holdings, LLC, a business entity owned by Drew Pefferle and Jill Pefferle. The Applicant has applied for a new General Lease – Recreational and Protective Structure Use, for continued use and maintenance of the existing facilities.

The facilities are used for recreational boating and shoreline protection. Recreational boating is a water-dependent activity and is generally consistent with the common law Public Trust Doctrine. The California Legislature has identified private recreational boating facilities as an authorized use of Public Trust lands (Pub. Resources Code, § 6503.5). The existing floating boat dock and appurtenant facilities have existed at this location for many years. These facilities are located directly adjacent to the Applicant's upland property.

The proposed lease does not alienate the State's fee simple interest or permanently impair public rights. The lease is limited to a 10-year term, does not grant the lessee exclusive rights to the lease premises, and reserves an easement to the public for Public Trust consistent-uses. Upon termination of the lease, the lessee may be required to remove all improvements from State land.

The proposed lease requires the lessee to insure the lease premises and indemnify the State for any liability incurred as a result of the lessee's activities thereon. The lease also requires the payment of annual rent to compensate the people of the State for the occupation of the public land involved.

### Climate Change:

Climate change impacts including sea-level rise, increased wave activity, storm events, and flooding are not limited to the open coast. The existing structures within the proposed lease area are located along the Sacramento River within a region identified as tidally influenced. The subject facilities are vulnerable to flooding at current sea levels and at a higher risk of flood exposure given future projected scenarios of sea-level rise. The facilities associated in this lease area include an existing floating boat dock, two-pile dolphin, three pilings, adjustable gangway, and fixed bank protection.

By 2030, California's coast could see up to 1 foot of sea-level rise (from year 2000 levels), 2 feet by 2050, and possibly more than 5 feet by 2100 (National Research Council 2012). This effect could increase the Sacramento River's inundation levels within the lease area. Rising sea levels can lead to increased flooding through regular inundation and larger flooding events when combined with tidal events and storm surges. These climate change and sea-level rise impacts can also affect erosion and sedimentation rates through increased wave action and scour, which in turn can lead to decreased shoreline stability and structure. In addition, as stated in Safeguarding California (California Natural Resources Agency 2014), climate change is projected to increase the frequency and severity of natural disasters related to flooding, drought, and storms (especially when coupled with sea-level rise).

Climate change could have a number of impacts for this region. The amount and timing of snowmelt runoff will likely change such that runoff pulses are earlier in the season and stronger precipitation events will occur over a shorter period of time. This outcome is because warming temperatures will result in more water falling as rain rather than snow, earlier spring snowmelt, and less snowpack overall. In rivers and tidally influenced waterways, more frequent and powerful storms can result in increased flooding conditions and damage from storm-created debris. In addition, there will be greater amounts of runoff because less water will be trapped at higher altitudes in snowpack. Conversely, climate-change induced droughts could decrease river levels and flow for extended periods of time. Climate change and sea-level rise will further influence coastal and riverine areas by changing erosion and sedimentation rates. In rivers and tidally influenced waterways, flooding and storm flow will likely increase scour decreasing bank stability and structure.

The combination of these projected conditions could potentially raise the likelihood of damage to structures within the lease premises during the term of the lease. For example, the potential for more frequent and stronger storm events may expose the lease area structures to higher flood risks and cause structures to be damaged or dislodged, presenting hazards to public safety, as well as dangers for navigation within the channel. Conversely, prolonged drought conditions could lower water levels exposing previously submerged structures to the elements potentially leading to increased wear and tear on the pilings and dock, reduce navigability of the channel thereby increasing hazards, and impact the function and utility of the lease area structures.

The floating boat dock and gangway are adaptable to variable water levels, allowing them to rise and fall with storms and droughts and increasing their resiliency to some climate change impacts, but may require more frequent maintenance to ensure continued function during and after storm seasons and to avoid dislodgement of dock facilities. The fixed three pilings and bank protection may need to be reinforced to withstand higher levels of flood exposure. The bank protection and vegetation provide stability and reduce the amount of erosion and scour pressure that the structures may experience during future events. Still, these structures remain at risk of accelerated deterioration from currents and floods. Regular maintenance, as required by the terms of the lease, will reduce the likelihood of severe structural degradation or dislodgement.

### **Conclusion:**

For all the reasons above, Commission staff believes the issuance of this lease will not substantially interfere with Public Trust needs, at this location at this time, or for the foreseeable term of the proposed lease, is consistent with the common law Public Trust Doctrine and in the best interests of the State.

#### OTHER PERTINENT INFORMATION:

- 1. This action is consistent with Strategy 1.1 of the Commission's Strategic Plan to deliver the highest levels of public health and safety in the protection, preservation, and responsible economic use of the lands and resources under the Commission's jurisdiction.
- 2. Staff recommends that the Commission find that issuance of the proposed lease is exempt from the requirements of the California Environmental Quality Act (CEQA) as a categorically exempt project. The project is exempt under Class 1, Existing Facilities; California Code of Regulations, title 2, section 2905, subdivision (a)(2).

Authority: Public Resources Code section 21084 and California Code of Regulations, title 14, section 15300 and California Code of Regulations, title 2, section 2905.

3. This activity involves lands that are identified as possessing significant environmental values pursuant to Public Resources Code section 6370 et seq., but such activity will not affect those significant lands. Based on staff's consultation with the persons nominating such lands and through the CEQA review process, it is staff's opinion that the project, as proposed, is consistent with its use classification.

#### **EXHIBITS:**

- A. Land Description
- B. Site and Location Map

#### **RECOMMENDED ACTION:**

It is recommended that the Commission:

### **CEQA FINDING:**

Find that issuance of the lease is exempt from the requirements of CEQA pursuant to California Code of Regulations, title 14, section 15061 as a categorically exempt project, Class 1, Existing Facilities; California Code of Regulations, title 2, section 2905, subdivision (a)(2).

### **PUBLIC TRUST AND STATE'S BEST INTERESTS:**

Find that the proposed lease will not substantially impair the public rights to navigation and fishing or substantially interfere with Public Trust needs and values at this location, at this time, or for the foreseeable term of the lease, and is consistent with the common law Public Trust Doctrine, and is in the best interests of the State.

### SIGNIFICANT LANDS INVENTORY FINDING:

Find that this activity is consistent with the use classification designated by the Commission for the land pursuant to Public Resources Code section 6370 et seq.

### **AUTHORIZATION:**

Authorize issuance of a General Lease – Recreational and Protective Structure Use to DRILL Holdings, LLC, beginning May 10, 2017, for a term of 10 years, for the continued use and maintenance of an existing floating boat dock, two-pile dolphin, three pilings, gangway, and bank protection, as described in Exhibit A and shown on Exhibit B (for reference purposes only) attached and by this reference made a part hereof; consideration for the floating boat dock, two-pile dolphin, three pilings, and gangway: \$338 per year, with an annual Consumer Price Index adjustment; consideration for the bank protection: the public use and benefit; with the State reserving the right at any time to set a monetary rent if the Commission finds such action to be in the State's best interests; and liability insurance in an amount no less than \$1,000,000 per occurrence.

### LAND DESCRIPTION

A parcel of tide and submerged land situate in the bed of the Sacramento River lying adjacent to Swamp and Overflow Survey 905 patented June 10, 1869, Sacramento County, State of California, more particularly described as follows:

All those lands underlying an existing floating boat dock, two-piling dolphin, three pilings and gangway, lying adjacent to that parcel as described in Exhibit "A" of that Grant Deed recorded March 29, 2017, in Book 20170329 Page 0523 in Official Records of said County.

TOGETHER WITH any applicable impact area(s).

ALSO TOGETHER WITH that land lying immediately beneath any bank protection structure adjacent to said parcel.

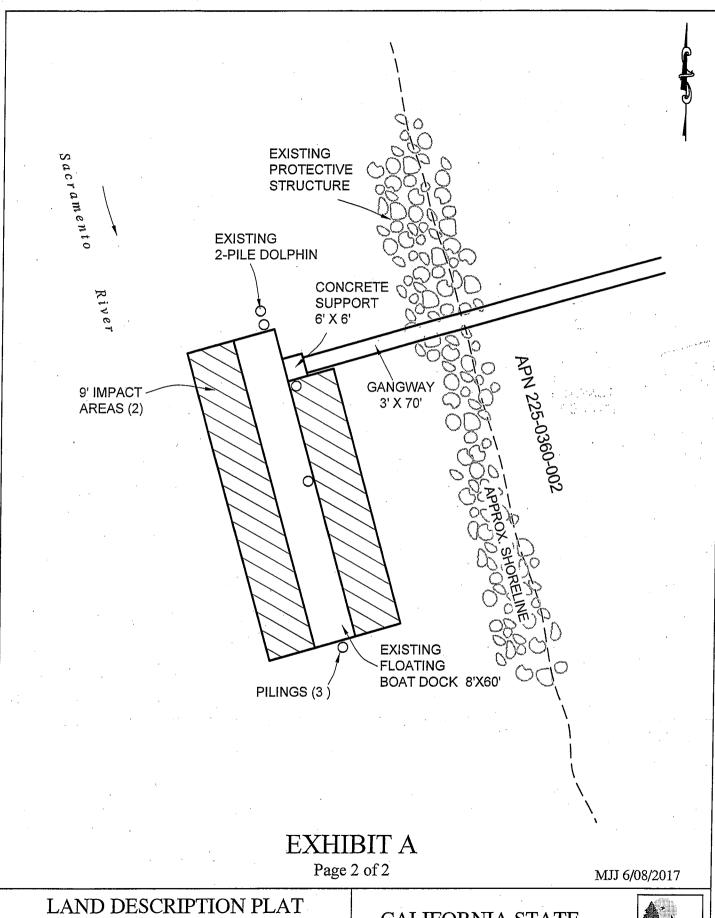
EXCEPTING THEREFROM any portion(s) lying landward of the Ordinary High Water Mark of the left bank of the Sacramento River.

Accompanying plat is hereby made part of this description.

### **END OF DESCRIPTION**

Prepared May 30, 2017 by the California State Lands Commission Boundary Unit.

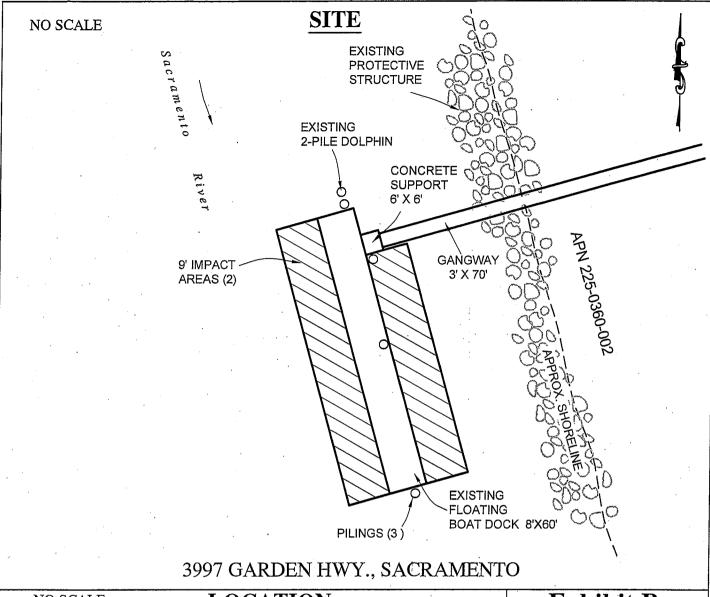


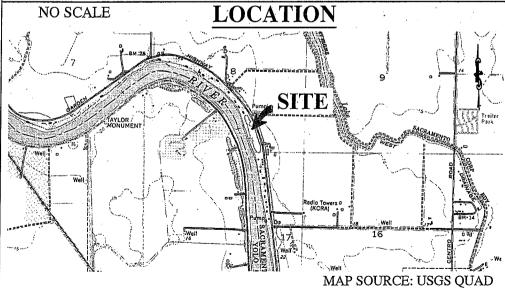


LAND DESCRIPTION PLAT PRC 8746.1, DRILL HOLDINGS, LLC SACRAMENTO COUNTY

CALIFORNIA STATE LANDS COMMISSION







This Exhibit is solely for purposes of generally defining the lease premises, is based on unverified information provided by the Lessee or other parties and is not intended to be, nor shall it be construed as, a waiver or limitation of any State interest in the subject or any other property.

## Exhibit B

PRC 8746.1
DRILL HOLDINGS, LLC
APN 225-0360-002
GENERAL LEASE RECREATIONAL &
PROTECTIVE STRUCTURE USE
SACRAMENTO COUNTY

