CALENDAR ITEM C78

Α	72	10/14/14
		PRC 3243.1
S	34	A. Franzoia

GENERAL LEASE - RECREATIONAL USE

APPLICANT:

Jane P. King

AREA, LAND TYPE, AND LOCATION:

Sovereign land located in the Main Channel of Huntington Harbour, adjacent to 16662 Somerset Lane, Huntington Beach, Orange County.

AUTHORIZED USE:

The continued use and maintenance of a boat dock and access ramp.

LEASE TERM:

10 years, beginning November 21, 2014.

CONSIDERATION:

Annual rent in the amount of \$1,291, with an annual Consumer Price Index adjustment.

SPECIFIC LEASE PROVISIONS:

Insurance:

Liability insurance in the amount of no less than \$1,000,000 per occurrence.

Other:

No permanent roof or other enclosure will be constructed on the Lease Premises. Applicant agrees that any proposed use of the Lease Premises that includes an extension of the actual living quarters constitutes residential use and is prohibited.

OTHER PERTINENT INFORMATION:

- 1. The Applicant owns the upland adjoining the lease premises.
- 2. The State of California acquired fee ownership of the Huntington Harbour Main and Midway Channels in 1962 as a result of a land exchange entered into between the Commission and the Huntington Harbour

CALENDAR ITEM NO. C78 (CONT'D)

Corporation, recorded as the Amended Agreement for the Exchange of Lands in the Sunset Beach Area, Orange County, California, and recorded on March 7, 1963, in Book 6457, Page 819, Official Records, Orange County, California. Projects, including new development or maintenance of existing facilities, extending into these Channels beyond the bulkhead line require a lease from the Commission pursuant to Public Resources Code section 6501.1. The Applicant's upland property is located along the Main Channel of Huntington Harbour.

- 3. On August 8, 2005 the Commission authorized a ten-year Recreational Pier Lease effective November 21, 2004, to Jane P. King. The lease will expire on November 20, 2014. The Applicant is now applying for a new General Lease Recreational Use.
- 4. The staff recommends that the Commission find that this activity is exempt from the requirements of the California Environmental Quality Act (CEQA) as a categorically exempt project. The project is exempt under Class 1, Existing Facilities; California Code of Regulations, Title 2, section 2905, subdivision (a)(2).
- 5. This activity involves lands identified as possessing significant environmental values pursuant to Public Resources Code section 6370 et seq., but such activity will not affect those significant lands. Based upon the staff's consultation with the persons nominating such lands and through the CEQA review process, it is the staff's opinion that the project, as proposed, is consistent with its use classification.

EXHIBITS:

- A. Land Description
- B. Site and Location Map

RECOMMENDED ACTION:

It is recommended that the Commission:

CEQA FINDING:

Find that the activity is exempt from the requirements of CEQA pursuant to California Code of Regulations, Title 14, section 15061 as a categorically exempt project, Class 1, Existing Facilities; California Code of Regulations, Title 2, section 2905, subdivision (a)(2).

CALENDAR ITEM NO. C78 (CONT'D)

SIGNIFICANT LANDS INVENTORY FINDING:

Finds that this activity is consistent with the use classification designated by the Commission for the land pursuant to Public Resources Code section 6370 et seq.

AUTHORIZATION:

Authorize issuance of a General Lease-Recreational Use to Jane P. King beginning November 21, 2014, for a term of 10 years, for a boat dock and access ramp as described on Exhibit A and shown on Exhibit B attached and by this reference made a part hereof; consideration to be annual rent in the amount of \$1,291, with an annual Consumer Price Index adjustment; and liability insurance in the amount of no less than \$1,000,000 per occurrence.

EXHIBIT A

PRC 3243.1

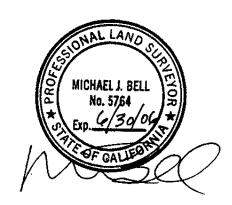
LAND DESCRIPTION

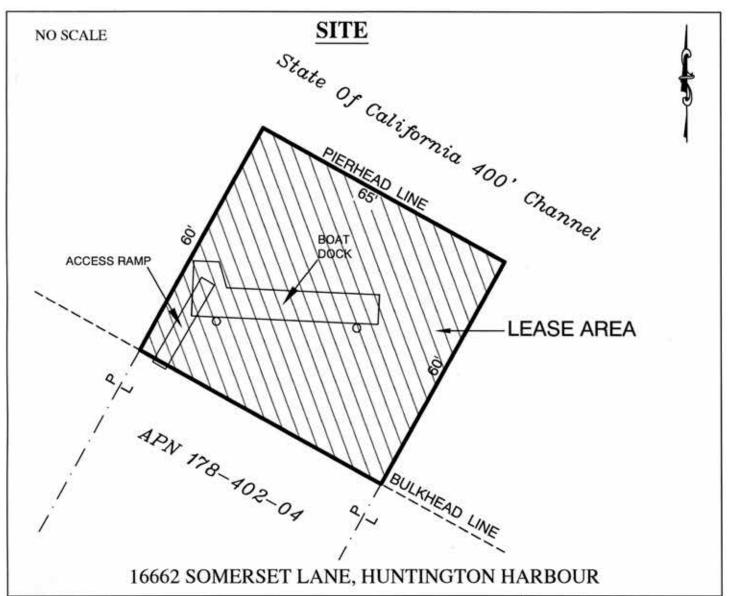
A parcel of submerged land in Huntington Harbour, in the City of Huntington Beach, Orange County, California, described as follows:

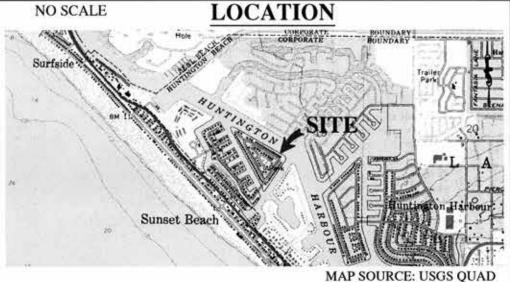
Beginning at the most northerly corner of Lot 30, as said lot is shown and so designated on that certain map of Tract No. 4677 filed in Book 168, Pages 14 through 18 of Official Records of said County; thence along the northeasterly extension of the northwesterly line of said lot 60.00 feet, more or less, to the pierhead line as said pierhead line is described in Resolution No. 5908, passed and adopted August 1, 1988 by the City Council of said City; thence southeasterly along said pierhead line to the northeasterly extension of the southeasterly line of said lot; thence along said extension 60.00 feet, more or less, to the most easterly corner of said lot; thence northwesterly along the northeasterly line of said lot to the point of beginning.

END OF DESCRIPTION

Prepared 07/13/2005 by the California State Lands Commission Boundary Unit







This Exhibit is solely for purposes of generally defining the lease premises, is based on unverified information provided by the Lessee or other parties and is not intended to be, nor shall it be construed as, a waiver or limitation of any State interest in the subject or any other property.

Exhibit B

PRC 3243.1 KING APN 178-402-04 GENERAL LEASE -RECREATIONAL USE ORANGE COUNTY

