# CALENDAR ITEM C10

Α	4	10/19/12
		PRC 5509.9
S	1	R. Barham

## **GENERAL LEASE – RECREATIONAL USE**

#### **APPLICANTS:**

Ronald W. Dollens and Susan S. Dollens, as Trustees of the Dollens 2003 Revocable Trust dated September 4, 2003

# AREA, LAND TYPE, AND LOCATION:

Sovereign land in Lake Tahoe, adjacent to 2560 West Lake Boulevard, Tahoe City, Placer County.

## **AUTHORIZED USE:**

Use and maintenance of two existing mooring buoys not previously authorized by the Commission.

#### LEASE TERM:

10 years, beginning October 19, 2012.

#### CONSIDERATION:

No monetary consideration pursuant to Public Resources Code section 6503.5.

#### **SPECIFIC LEASE PROVISIONS:**

Insurance:

Liability insurance in the amount of no less than \$1,000,000.

#### Other:

The proposed lease contains a provision requiring the Applicants to obtain authorization from the Tahoe Regional Planning Agency (TRPA) for the mooring buoys within two years of the adoption of a Final Environmental Impact Statement (FEIS) for the Lake Tahoe Shorezone Ordinance Amendments and approval of the amended ordinances. This is a continuation of the process the Commission used from approximately 1995 to October 2008 when TRPA adopted an FEIS and Ordinance Amendments supported by the FEIS. In September 2010, the U.S. District Court invalidated the FEIS and nullified the Amendments. When additional information is available, Commission staff will advise the Commission on any suggested modifications to the process used by the Commission pending resolution of the TRPA FEIS and ordinance issues.

#### OTHER PERTINENT INFORMATION:

1. Applicants own the upland parcel adjoining the lease premises.

# CALENDAR ITEM NO. **C10** (CONT'D)

- 2. On July 19, 1978, the Commission authorized a Recreational Pier Permit with Peter B. and Judith K. Topol for the construction, use, and maintenance of a pier. On July 5, 1979, staff was notified that the pier was never constructed and the lease was terminated. In 2004, the upland parcel was transferred to Ronald W. Dollens and Susan S. Dollens, as Trustees of the Dollens 2003 Revocable Trust dated September 4, 2003. Applicants are now applying for a new General Lease Recreational Use for the use and maintenance of two existing mooring buoys not previously authorized.
- 3. On October 8, 2011, Chapter 585, Statutes of 2011 became law. The law took effect on January 1, 2012. This new law repeals section 6503.5 of the Public Resources Code, which had allowed rent-free use of State-owned land by certain private parties for their recreational piers. It replaced the former section with a new section 6503.5 which provides that the State Lands Commission "shall charge rent for a private recreational pier constructed on state lands." The law provides for two exceptions to the imposition of rent. Those exceptions are for:
  - A. A lease in effect on July 1, 2011 through the remaining term of that lease. If a lease in effect on July 1, 2011 expires or is otherwise terminated, any new lease will be subject to rent; and
  - B. A lease for which the lease application and application fees were submitted to the Commission prior to March 31, 2011.

Because the application was submitted to the Commission prior to March 31, 2011, the lease meets the statutory requirements for an exception to recently-enacted changes to Section 6503.5 of the Public Resources Code for the term of this lease.

- 4. The Applicants' two mooring buoys have been in Lake Tahoe for many years, but were not previously authorized by the Commission. Staff recommends bringing the placement of the Applicants' existing mooring buoys under lease, subject to the Applicants' obtaining TRPA permit authorization.
- 5. The staff recommends that the Commission find that this activity is exempt from the requirements of CEQA as a categorically exempt project. The project is exempt under Class 1, Existing Facilities; California Code of Regulations, Title 2, section 2905, subdivision (a)(2).

# CALENDAR ITEM NO. C10 (CONT'D)

Authority: Public Resources Code section 21084 and California Code of Regulations, Title 14, section 15300 and California Code of Regulations, Title 2, section 2905.

6. This activity involves lands identified as possessing significant environmental values pursuant to Public Resources Code section 6370 et seq., but such activity will not affect those significant lands. Based upon the staff's consultation with the persons nominating such lands and through the CEQA review process, it is the staff's opinion that the project, as proposed, is consistent with its use classification.

## **EXHIBITS:**

- A. Land Description
- B. Site and Location Map

#### RECOMMENDED ACTION:

It is recommended that the Commission:

#### **CEQA FINDING:**

Find that the activity is exempt from the requirements of CEQA pursuant to California Code of Regulations, Title 14, section 15061 as a categorically exempt project, Class 1, Existing Facilities; California Code of Regulations, Title 2, section 2905, subdivision (a)(2).

## SIGNIFICANT LANDS INVENTORY FINDING:

Find that this activity is consistent with the use classification designated by the Commission for the land pursuant to Public Resources Code section 6370 et seq.

## **AUTHORIZATION:**

Authorize issuance of a General Lease – Recreational Use to Ronald W. Dollens and Susan S. Dollens, as Trustees of the Dollens 2003 Revocable Trust dated September 4, 2003, beginning October 19, 2012, for a term of 10 years, for the use and maintenance of two mooring buoys as described in Exhibit A and shown on Exhibit B (for reference purposes only) attached and by this reference made a part hereof; no monetary consideration pursuant to Public Resources Code section 6503.5; and liability insurance in the amount of no less than \$1,000,000.

# LAND DESCRIPTION

Two (2) parcels of submerged land situate in the bed of Lake Tahoe, lying adjacent to Lot 4 of fractional Section 24, Township 15 North, Range 16 East, MDM., as shown on Official Government Township Plat approved April 11, 1884, County of Placer, State of California, and more particularly described as follows:

## PARCEL 1 & 2 – BUOYS

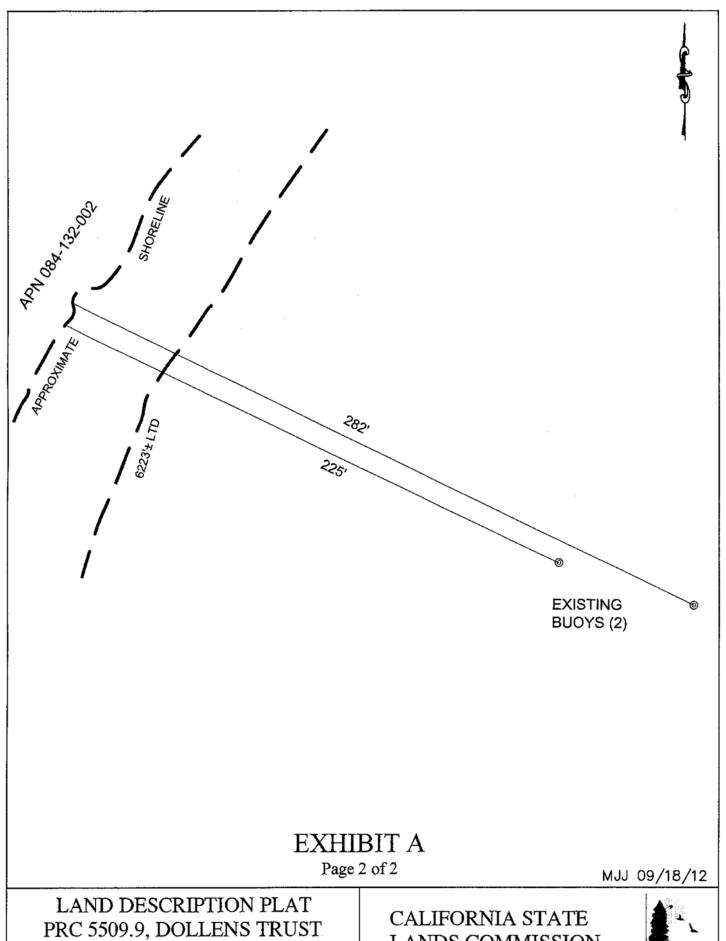
Two (2) circular parcels of land, each being 50 feet in diameter, underlying two (2) existing buoys lying adjacent to Lot 5 as described in Exhibit "A" of that Trust Transfer Deed recorded October 07, 2004 in Document Number 2004-0133633 in Official Records of said County.

Accompanying plat is hereby made part of this description.

## **END OF DESCRIPTION**

Prepared August 14, 2012 by the California State Lands Commission Boundary Unit.

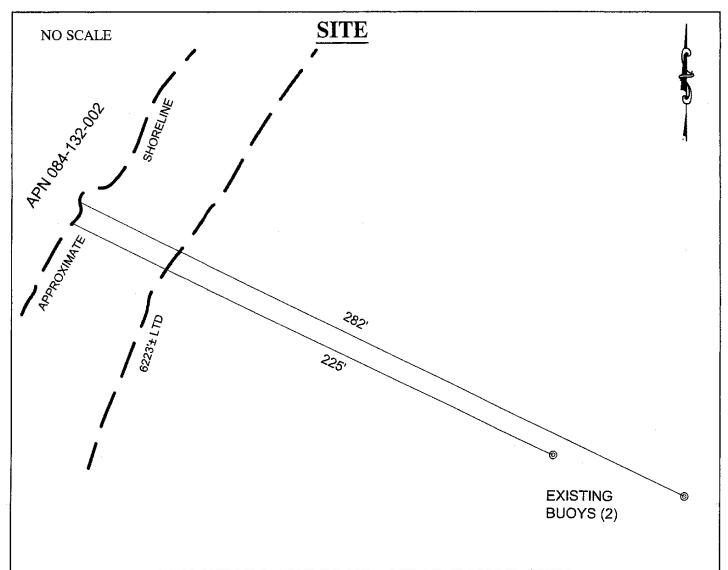




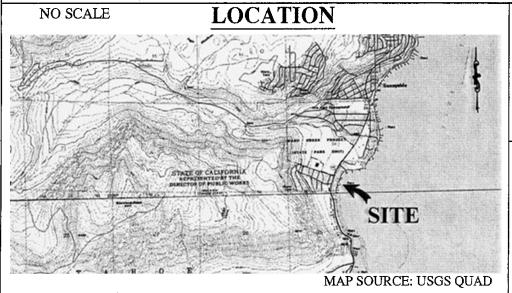
PLACER COUNTY

LANDS COMMISSION





# 2560 WEST LAKE BLVD., NEAR TAHOE CITY



This Exhibit is solely for purposes of generally defining the lease premises, is based on unverified information provided by the Lessee or other parties and is not intended to be, nor shall it be construed as, a waiver or limitation of any State interest in the subject or any other property.

# Exhibit B

PRC 5509.9
DOLLENS TRUST
APN 084-132-002
GENERAL LEASE RECREATIONAL USE
PLACER COUNTY

