# MINUTE ITEM

This Calendar Item No (244) was approved as Minute Item No. 444 by the California State Lands Commission by a vote of 2 to 2 at its (2-3-99) meeting.

# CALENDAR ITEM

- A 34
- S 17

PRC 8110

09/03/99 W 24040 J. Smith

# **GENERAL LEASE - RIGHT OF WAY USE**

# LESSEE:

Windland, Inc. 10448 Garverdale Court, Suite 606 Boise, Idaho 83704

# AREA, LAND TYPE, AND LOCATION:

.91 acres, more or less, of school lands in the NE1/4 of the NE1/4, Section 18, T11N, R13W, SBM, near Mojave, Kern County.

# AUTHORIZED USE:

Graded dirt access road and drainage culvert.

# LEASE TERM:

Twenty years, beginning September 1, 1999.

# **CONSIDERATION:**

\$100 per year; with the State reserving the right to fix a different rent periodically during the lease term, as provided in the lease.

# SPECIFIC LEASE PROVISIONS:

Insurance:

Liability insurance: Combined single limit coverage of \$1,000,000.

# **OTHER PERTINENT INFORMATION:**

1. Applicant owns the lands adjoining the lease premises.

2. Applicant is requesting a right of way lease for a 30-foot wide, 1,320-foot long graded dirt access road across State school lands to facilitate access to its private property for purposes of developing a wind farm. Existing public access exists along the eastern portion of Section 18 up to the State's school land parcel. A natural drainage channel crosses the proposed road alignment. Applicant is also requesting approval for the

> CALENDAR PAGE 000266 MINUTE PAGE 006383

-1-

# CALENDAR ITEM NO. C44 (CONT'D)

possible installation of a 36-inch drainage culvert under the dirt access road. Kern County's ordinances require the Applicant to provide an erosion/sedimentation control plan and a certified grading plan. The County deems these requirements as sufficient mitigation of erosion.

- 3. A Mitigated Negative Declaration was prepared and adopted for this project by Kern County. The California State Lands Commission's staff has reviewed such document. A Mitigation Monitoring Program was adopted by Kern County.
- 4. This activity involves lands identified as possessing significant environmental values pursuant to Public Resources Code sections 6370, et seq. Based upon the staff's consultation with the persons nominating such lands and through the CEQA review process, it is the staff's opinion that the project, as proposed, is consistent with its use classification.

# **APPROVALS OBTAINED:**

Kern County.

# **EXHIBITS:**

- A. Location and Site Map
- B. Land Description
- C. Notice of Determination
- D. Mitigation Monitoring Program

# PERMIT STREAMLINING ACT DEADLINE:

January 11, 2000

# **RECOMMENDED ACTION:**

IT IS RECOMMENDED THAT THE COMMISSION:

# **CEQA FINDING:**

FIND THAT A MITIGATED NEGATIVE DECLARATION AND A MITIGATION MONITORING PROGRAM WERE PREPARED AND ADOPTED FOR THIS PROJECT BY KERN COUNTY AND THAT THE COMMISSION HAS REVIEWED AND CONSIDERED THE INFORMATION CONTAINED THEREIN.

ADOPT THE MITIGATION MONITORING PROGRAM, AS CONTAINED IN EXHIBIT D, ATTACHED HERETO.

CALENDAR PAGE

MINUTE PAGE 006334

# CALENDAR ITEM NO. C44 (CONT'D)

# SIGNIFICANT LANDS INVENTORY FINDING:

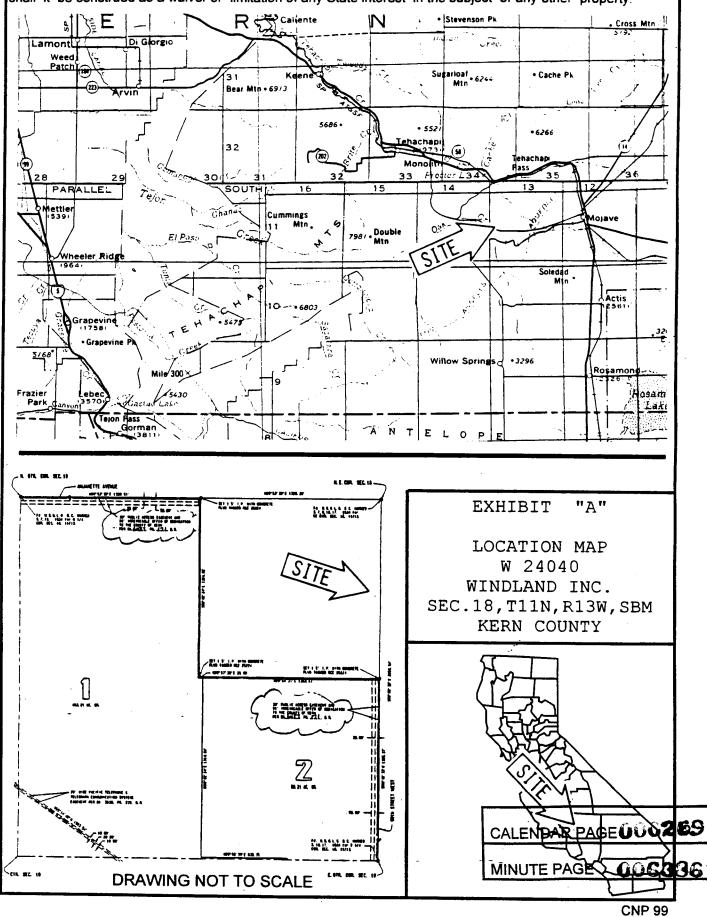
FIND THAT THIS ACTIVITY IS CONSISTENT WITH THE USE CLASSIFICATION DESIGNATED BY THE COMMISSION FOR THE LAND PURSUANT TO PUBLIC RESOURCES CODE SECTIONS 6370, ET SEQ.

# **AUTHORIZATION:**

AUTHORIZE ISSUANCE TO WINDLAND, INC. OF A GENERAL LEASE -RIGHT OF WAY USE, BEGINNING SEPTEMBER 1, 1999, FOR A TERM OF TWENTY YEARS, FOR CONSTRUCTION AND MAINTENANCE OF A GRADED DIRT ACCESS ROAD AND THE INSTALLATION OF A 36-INCH DRAINAGE CULVERT ON THE LAND DESCRIBED ON EXHIBIT B ATTACHED AND BY THIS REFERENCE MADE A PART HEREOF; ANNUAL RENT IN THE AMOUNT OF \$100, WITH THE STATE RESERVING THE RIGHT TO FIX A DIFFERENT RENT PERIODICALLY DURING THE LEASE TERM, AS PROVIDED IN THE LEASE; LIABILITY INSURANCE FOR COMBINED SINGLE LIMIT COVERAGE OF \$1,000,000.

CALENDAR PAG	601268
MINUTE PAGE	006385

This Exhibit is solely for purposes of generally defining the lease premises and is not intended to be, nor shall it be construed as a waiver or limitation of any State interest in the subject or any other property.



ŗ

# EXHIBIT "B" LAND DESCRIPTION

ź

W 24040

A strip of land 30 feet wide, across California State school lands situated in Section 18, Township 11 North, Range 13 West, San Bernardino Meridian, in Kern County, California and lying 15 feet on each side of the following described centerline:

COMMENCING at the northeast corner of Section 18, Township 11 North, Range 13 West, San Bernardino Meridian, as said corner is described in Parcel Map No. 9331, recorded in Book 41, P.M., Page 86 of Official Records in the County Recorders Office of Kern County; thence S89°53'30"W, 15.00 feet along the north section line of said section 18 to the POINT OF BEGINNING; thence S00°02'33"W, parallel to the east section line of said section 18, 1,325 feet, plus or minus to the intersection with the northerly line of Lot 2, as said lot is described in the above mentioned Parcel Map and the end of the herein described centerline.

# END DESCRIPTION

000270 CALENDAR PAGE 06237 **MINUTE PAGE** 

5/18/99 pm #5	- RECEIVED WITH FEE RECEIPT # Demin "EXHIBIT C" Club A Bernick
, ,	NOTICE OF DETERMINATION (CALIFORNIA ENVIRONMENTAL QUALITY ACT OF 1970) JAMESA PHOADEE, CLERK BY
TO WHOM I	T MAY CONCERN:
1. described pr	The Board of Supervisors of the County of Kern has approved the following oject in the County of Kern, State of California:
	a. Applicant, or sponsoring agency or department: Windland, Inc.
	<ul> <li>Name of Project: Amendment of Zoning Map No. 197, Zone Change Case No. 34</li> </ul>
	c. Location of Project: One mile north of Oak Creek Road, approximately three miles east of Cameron Road, northwest of Mojave
	d. Description of Project: A change in zone district from A-1 (Limited Agriculture) Zone District to A WE (Exclusive Agriculture - Wind Energy) Zone District
2.	The form of such approval and the date thereof is:
	Resolution No. 99-130 Adopted May 18, 1999
	Ordinance NoG-6597 AdoptedMay 18, 1999
3. will not have	The Board of Supervisors has determined that said project a significant effect on the environment.
4. provisions of determined t	No Environmental Impact Report (EIR) was prepared pursuant to the first the California Environmental Quality Act of 1970 (CEQA), said Board having that no EIR was necessary in its consideration and approval of said project.

5. A Negative Declaration and Mitigation Measures Monitoring Program has been prepared for said project pursuant to the provisions of CEQA, and a copy of same may be examined during regular business hours at the offices of the Clerk of the Board of Supervisors, Fifth Floor, Kern County Administrative Center, 1115 Truxtun Avenue, Bakersfield, California 93301.

Dated this 18th day of May , 1999.

DENISE PENNELL Clerk of the Board of Supervisors County of Kern, State of California

۵ **Deputy Clerk** 

Telephone: 868-3585 835623 CC19980034

Notice of Environmental Docu Posted by County Clerk on A	164 [[
and for 30 days thereafter, Pu Section 21152(C), Public Read	CALENDAR PAGE 000271
	MINUTE PAGE COG388

# MONITORING PROGRAM #1 FOR

#### Amendment of Zoning Map No. 197, Zone Change Case No. 34 Windland, Inc. (PP99224)

# 1. MITIGATION MEASURE (from Negative Declaration):

The applicant/operator shall ensure that all vehicles entering the site are required to stay on designated roads and are not permitted to use road berms or shoulders to turn around. Signs shall be posted at appropriate locations to be determined by the applicant/developer indicating the designated vehicular access routes and turnaround prohibition. Prior to approval of a site plan, required by Section 19.64.130 of the Kern Zoning Ordinance, the applicant/developer shall provide a plan for the access roads and proposed sign locations to the project biologist. Ms. Patrice Gould, for her review and approval. The applicant/developer shall provide a copy of Ms. Gould's written approval of this plan to the Planning Director before approval of the wind farm site plan.

# 2. JUSTIFICATION (from Initial Study)

<u>بر</u>

Measure recommended by project biologist to avoid averse effects on biological resources.

3.	IRUSTEE AGENCIES	JURISDICTION
	State Department of Fish and Game State Land Commission State Department of Parks and Recreation University of California	YES NO X X X X X
	OTHER PUBLIC AGENCIES Kern County Planning Department U.S. Fish and Wildlife Service	x x
4.	MONITORING AGENCY/FIRM: Kern County Planning Department	
5.	PROCEDURE - STEPS TO COMPLIANCE	(unique to each project)
	A. Prior to submitting a site plan for review, required by this mitigation measure and she	the wind farm developer shall prepare the plan all have it reviewed by Patrice Gould.
-	B. The applicant/developer shall provide a copy Director prior to approval of the wind farm	y of Ms. Gould's written approval to the Planning site plan.
· 6.	COMPLIANCE (each procedure step to be sign	ned off and dated by monitor)
	Α.	
	В.	
<b>7.</b>	COMMENTS:	
8.	Fees: Receipt # Date: .	Rec'd By:
	Prepared By:	Date:
		CALENDAR PAGE
		CALENDAR PAGE 000272 MINUTE PAGE 005389

#### MONITORING PROGRAM #2 FOR

#### Amendment of Zoning Map No. 197, Zone Change Case No. 34 Windland, Inc. (PP99224)

#### 1. MITTIGATION MEASURE (from Negative Declaration):

No equipment, vehicle movement, parking, or storage outside of approved access roads and work areas shall be permitted.

#### 2. JUSTIFICATION (from Initial Study)

تر

Measure recommended by project biologist to avoid averse effects on biological resources.

٥.	TRUSTEE AGENCIES	100050	JUKISUL TION	
		YES	NO	
	State Department of Fish and Game	x		
	State Land Commission		X	
	State Department of Parks and Recreation		x	
	University of California		x	
	OTHER PUBLIC AGENCIES			
	Kem County Planning Department	x		
	U.S. Fish and Wildlife Service	x		
4.	MONITORING AGENCY/FIRM:			
	Kern County Planning Department			
5.	PROCEDURE - STEPS TO COMPLIANCE (unique to each project)			

A. Prior to submitting a site plan for review, the wind farm developer shall prepare the plan required by this mitigation measure and shall have it reviewed by Patrice Gould.

B.

6. COMPLIANCE (each procedure step to be signed off and dated by monitor)

Α.


B.

7. COMMENTS:

8. Fee

Fees: \_\_\_\_\_ Receipt # \_\_\_\_\_ Date: \_\_\_\_\_ Rec'd By: \_\_\_\_\_

Prepared By: \_\_\_\_\_ Date: \_\_\_\_\_



TIDICDICTION

# MONITORING PROGRAM #3 FOR

# Amendment of Zoning Map No. 197, Zone Change Case No. 34 Windland, Inc. (PP99224)

# 1. MITIGATION MEASURE (from Negative Declaration):

An appropriate speed limit shall be established in consultation with the project biologist and shall be posted on access roads. The applicant/operator shall ensure that the posted speed limit is observed by vehicles operating on the property to avoid collisions with wildlife, potential road kills, and to limit dust emissions caused by vehicles.

# 2. JUSTIFICATION (from Initial Study)

7

Measure recommended by project biologist to avoid averse effects on biological resources

3.	IRUSTEE AGENCIES	JURISDICTION
	State Department of Fish and Game State Land Commission State Department of Parks and Recreation University of California	YES NO X X X X X X
	OTHER PUBLIC AGENCIES	
	Kern County Planning Department U.S. Fish and Wildlife Service	X X
4.	MONITORING AGENCY/FIRM:	
	Kern County Planning Department	
5.	PROCEDURE - STEPS TO COMPLIANCE (unique to each pro	iect)
	A. Prior to submitting a site plan for review, the wind farm dever required by this mitigation measure and shall have it reviewed.	
	<b>В</b> .	
6.	COMPLIANCE (each procedure step to be signed off and dated by	monitor)
	Α.	
	B	
7.	COMMENTS:	
8.	Fees: Receipt # Date: Re	e'd By:
-	Prepared By: Datc:	

CALENDAR PAG	E 000274
MINUTE PAGE	

#### MONITORING PROGRAM #4 FOR

# Amendment of Zoning Map No. 197, Zone Change Case No. 34 Windland, Inc. (PP99224)

1. MITIGATION MEASURE (from Negative Declaration):

The applicant shall establish and implement a facility regulation requiring all litter, including cigarette butts and organic materials, to be removed from the site on a daily basis during construction.

# 2. JUSTIFICATION (from Initial Study)

Measure recommended by project biologist to avoid averse effects on biological resources.

3.	TRUSTEE AGENCIES	JURISD	JURISDICTION	
		YES	NO	
	State Department of Fish and Game	х		
	State Land Commission		х	
	State Department of Parks and Recreation		х	
	University of California		x	
	OTHER PUBLIC AGENCIES			
	Kern County Planning Department	x		
	U.S. Fish and Wildlife Service	x		

# 4. MONITORING AGENCY/FIRM:

Kern County Planning Department

# 5. PROCEDURE - STEPS TO COMPLIANCE (unique to each project)

- A. Applicant shall develop the required facility regulation before submitting a site plan for the wind farm to the Planning Department and shall provide a copy of written regulation and implementation strategy to the Planning Director.
- B.

6. COMPLIANCE (each procedure step to be signed off and dated by monitor)

А.

B.

7. COMMENTS:

Fees: \_\_\_\_\_\_ Receipt # \_\_\_\_\_ Date: \_\_\_\_\_ Date: \_\_\_\_\_\_

 Prepared By: \_\_\_\_\_\_ Date: \_\_\_\_\_\_

CALENDAR PAGE000275 006392 MINUTE PAGE

#### MONITORING PROGRAM #5 FOR

#### Amendment of Zoning Map No. 197, Zone Change Case No. 34 Windland, Inc. (P799224)

1. MITIGATION MEASURE (from Negative Declaration):

All construction activity shall be limited to the extent possible to achieve a minimum amount of disturbance.

2. JUSTIFICATION (from Initial Study)


Measure recommended by project biologist to avoid averse effects on biological resources.

3.	TRUSTEE AGENCIES	<u></u>	<b>JURISDICTION</b>		
		YES	NO		
	State Department of Fish and Game	x			
	State Land Commission		х		
	State Department of Parks and Recreation		х		
	University of California		х		
	OTHER PUBLIC AGENCIES				
	Kern County Planning Department	x			
	U.S. Fish and Wildlife Service	x			
4.	MONITORING AGENCY/FIRM:				
	Kern County Planning Department				

- 5. PROCEDURE STEPS TO COMPLIANCE (unique to each project)
  - A. The wind farm developer shall consult with Patrice Gould to determine the amount of grading necessary for turbine pads and access roads prior to issuance of grading or building permits.
  - B. The applicant/developer shall abide by any recommendations provided by Ms. Gould. A written copy shall be provided to the Planning Director prior to release of grading/building permits.
- 6. COMPLIANCE (each procedure step to be signed off and dated by monitor)
  - А.
  - B.

7. COMMENTS:

8.	Fees: Receipt #	Date:		Ree'd By:	
	Prepared By:		Date:		



#### MONITORING PROGRAM #6 FOR

#### Amendment of Zoning Map No. 197, Zone Change Case No. 34 Windland, Inc. (PP9224)

# 1. MITIGATION MEASURE (from Negative Declaration):

Precautions shall be taken to avoid hazardous waste spills and any gasoline or oil leaks from equipment used on site. In the event of a spill, the applicant/operator shall take immediate steps to clean up and remove the substance and any underlying contaminated soils.

# 2. JUSTIFICATION (from Initial Study)

Measure recommended by project biologist to avoid averse effects on biological resources.

3.	TRUSTEE AGENCIES	JURISDI	JURISDICTION	
		YES	NO	
	State Department of Fish and Game	X		
	State Land Commission		x	
	State Department of Parks and Recreation		х	
	University of California		x	
	OTHER PUBLIC AGENCIES			
	Kern County Planning Department	х		
	U.S. Fish and Wildlife Service	х		

#### 4. MONITORING AGENCY/FIRM:

Kern County Planning Department


#### 5. PROCEDURE - STEPS TO COMPLIANCE (unique to each project)

- A. Prior to approval of a site plan, the applicant/developer shall develop a plan for dealing with any spills of hazardous substances and shall provide a copy of said plan to the Planning Director.
- B.
- 6. COMPLIANCE (each procedure step to be signed off and dated by monitor)
  - Α.
  - Β.

7. COMMENTS:

8. Fees: \_\_\_\_\_ Receipt # \_\_\_\_\_ Date: \_\_\_\_\_ Rec'd By: \_\_\_\_\_

Prepared By: \_\_\_\_\_ Date: \_\_\_\_\_



#### MONITORING PROGRAM #7 FOR

# Amendment of Zoning Map No. 197, Zone Change Case No. 34 Windland, Inc. (1759224)

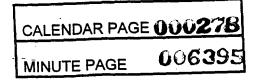
# 1. MITTGATION MEASURE (from Negative Declaration):

No unapproved improvements to access roads or road widening past existing berns shall be permitted unless approved in writing by the Planning Director after consulting with the project biologist. Any additional on-site road work shall be done in accordance with requirements of Section 19.64.140 of the Kern County Zoning Ordinance and as approved by the Kern County Engineering and Survey Services Department.

# 2. JUSTIFICATION (from Initial Study)

Measure recommended by project biologist to avoid averse effects on biological resources.

3.	TRUSTEE AGENCIES	JURISDICTION
	State Department of Fish and Game State Land Commission State Department of Parks and Recreation University of California	YES NO X X X X X
	OTHER PUBLIC AGENCIES	
	Kern County Planning Department U.S. Fish and Wildlife Service	x x
4.	MONITORING AGENCY/FIRM:	
	Kern County Planning Department	
5.	PROCEDURE - STEPS TO COMPLIANCE (unique to each	project)
	A. Prior to submitting a site plan for review, the wind farm or required by this mitigation measure and shall have it review	
	В.	
6.	COMPLIANCE (each procedure step to be signed off and dated	l by monitor)
	<b>A</b> . '	
	В.	
7.	COMMENTS:	
8.	Fees: Receipt # Date:	_ Rec'd By:
	Prepared By: Date:	



#### MONITORING PROGRAM #8 FOR

# Amendment of Zoning Map No. 197, Zone Change Case No. 34 Windland, Inc. (PP99224)

1. MITIGATION MEASURE (from Negative Declaration):

The applicant/developer shall make a good faith effort to comply with the guidelines noted in the biological report to minimize potential avian collisions with wind generators in development of the wind farm.

#### 2. JUSTIFICATION (from Initial Study)

Measure recommended by project biologist to avoid averse effects on biological resources.

3.	TRUSTEE AGENCIES	JURISDICTION
	State Department of Fish and Game State Land Commission State Department of Parks and Recreation University of California	YES NO X X X X X
	OTHER PUBLIC AGENCIES	
	Kern County Planning Department U.S. Fish and Wildlife Service	x x
4.	MONITORING AGENCY/FIRM:	

Kern County Planning Department

#### 5. PROCEDURE - STEPS TO COMPLIANCE (unique to each project)

A. The applicant/developer shall review the recommendations contained in Ms. Gould's biological report and shall implement the recommendation for the design and operation of the wind farm as far as is feasible.

B.


6. COMPLIANCE (each procedure step to be signed off and dated by monitor)

Α.

B.

7. COMMENTS:

\_\_\_ Receipt # \_\_\_\_ Date: \_\_\_\_ Fees: \_\_\_\_ \_ Rec'd By: \_\_ 8. Date: Prepared By: \_\_\_\_



#### Amendment of Zoning Map No. 197, Zone Change Case No. 34 Windland, Inc. (P799224)

#### 1. MITIGATION MEASURE (from Negative Declaration):

Prior to approval of the wind farm site plan, the applicant/developer shall meet with the project archeologist in the field who shall identify the locations of the three rock quarry sites on the project site. Each site shall be fenced off in accordance with recommendations of the archeologist. Legal descriptions shall be prepared for each of the three sites, if the Southern San Joaquin Valley Archaeological Information Center determines that the finds warrant recordation as registered California archaeological sites.

#### 2. JUSTIFICATION (from Initial Study)

Measure is required to avoid damage to, or destruction of, known archaeological sites.

3.	TRUSTEE AGENCIES	JURISDICTION		
	State Department of Fish and Game State Land Commission State Department of Parks and Recreation University of California	YES	NO X X X	
	OTHER PUBLIC AGENCIES			
	Kern County Planning Department Southern San Josquin Valley Archaeological Information Center	x x		
4.	MONITORING AGENCY/FIRM:			
	Kern County Planning Department			
5.	PROCEDURE - STEPS TO COMPLIANCE (unique to each project)			
	A. Prior to submitting a site plan for the wind farm, the applicant/dev rock quarry sites in accordance with recommendations of a qualifi			
	B. The applicant/developer shall provide written verification from Planning Director that this measure has been implemented before a			
6.	COMPLIANCE (each procedure step to be signed off and dated by monitor)			
	Α.			
	В.		×	
7.	COMMENTS:			
8.	Fees: Receipt # Date: Rec'd	By:		
	Prepared By: Date:			

