MINUTE ITEM

This Calendar Item No. 20 was approved as Minute Item No. 30 by the California State Lands Commission by a vote of 3 to 4 at its 9-3-99 meeting.

CALENDAR ITEM C30

09/03/99		4	Α
WP 4158.1	PRC 4158.1		
J. Ludlow		1	S

GENERAL LEASE - RECREATIONAL USE

LESSEE:

Western Equities, LLC 441 West Plumb Lane Reno, NV 89509

AREA, LAND TYPE, AND LOCATION:

0.20 acres, more or less, of sovereign lands in Lake Tahoe, near Sunnyside, Placer County.

AUTHORIZED USE:

Continued use and maintenance of a pier, boat lift, and two mooring buoys as shown on the attached Exhibit A.

LEASE TERM:

Ten years, beginning March 31, 1999.

CONSIDERATION:

\$1,514 per year; with the State reserving the right to fix a different rent periodically during the lease term, as provided in the lease.

SPECIFIC LEASE PROVISIONS:

Liability Insurance:

Combine single limit coverage of \$500,000.

Other:

This lease is conditioned on Lessee's obtaining authorization form the Tahoe Regional Planning Agency (TRPA) for the mooring buoys within two years from the effective date of the authorization of the buoys by the Commission.

CALENDAR PAGE 000138
MINUTE PAGE 006312

CALENDAR ITEM NO. C30 (CONT'D)

OTHER PERTINENT INFORMATION:

1. Pursuant to the Commission's delegation of authority and the State CEQA Guidelines (Title 14, California Code of Regulations, section 15061), the staff has determined that this activity is exempt from the requirements of the CEQA as a categorically exempt project. The project is exempt under Class 1, Existing Facilities; Title 2, California Code of Regulations, section 2905 (a)(2).

Authority: Public Resources Code section 21084 and Title 14, California Code of Regulations, section 15300 and Title 2, California Code of Regulations, section 2905.

2. This activity involves lands identified as possessing significant environmental values pursuant to Public Resources Code sections 6370, et seq. Based upon the staff's consultation with the persons nominating such lands and through the CEQA review process, it is the staff's opinion that the project, as proposed, is consistent with its use classification.

FURTHER APPROVALS REQUIRED:

Buoys: Tahoe Regional Planning Agency

EXHIBIT:

A. Site and Location Map

PERMIT STREAMLINING ACT DEADLINE:

N/A

RECOMMENDED ACTION:

IT IS RECOMMENDED THAT THE COMMISSION:

CEQA FINDING:

FIND THAT THE ACTIVITY IS EXEMPT FROM THE REQUIREMENTS OF THE CEQA PURSUANT TO TITLE 14, CALIFORNIA CODE OF REGULATIONS, SECTION 15061 AS A CATEGORICALLY EXEMPT PROJECT, CLASS 1, EXISTING FACILITIES; TITLE 2, CALIFORNIA CODE OF REGULATIONS, SECTION 2905 (a)(2).

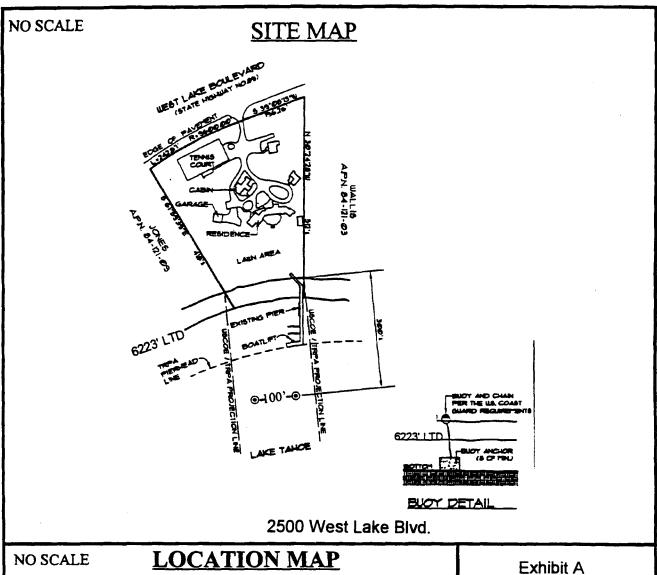
CALENDAR ITEM NO. C30 (CONT'D)

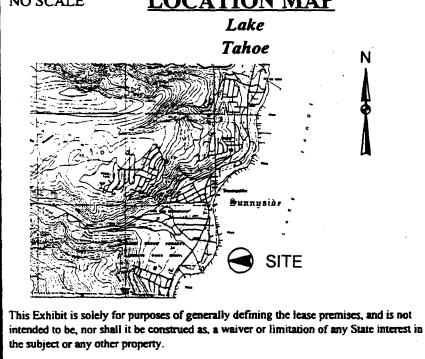
SIGNIFICANT LANDS INVENTORY FINDING:

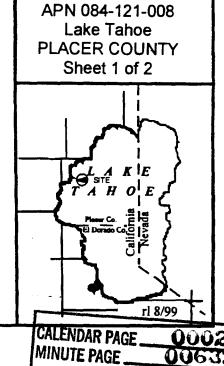
FIND THAT THIS ACTIVITY IS CONSISTENT WITH THE USE CLASSIFICATION DESIGNATED BY THE COMMISSION FOR THE LAND PURSUANT TO PUBLIC RESOURCES CODE SECTIONS 6370, ET SEQ.

AUTHORIZATION:

AUTHORIZE ISSUANCE TO WESTERN EQUITIES, LLC OF A GENERAL LEASE - RECREATIONAL USE, BEGINNING MARCH 31, 1999, FOR A TERM OF TEN YEARS, FOR CONTINUED USE AND MAINTENANCE OF A PIER, BOAT LIFT, AND TWO MOORING BUOYS ON THE LAND SHOWN ON EXHIBIT A ATTACHED AND BY THIS REFERENCE MADE A PART HEREOF; ANNUAL RENT IN THE AMOUNT OF \$1,514; WITH THE STATE RESERVING THE RIGHT TO FIX A DIFFERENT RENT PERIODICALLY DURING THE LEASE TERM, AS PROVIDED IN THE LEASE; LIABILITY INSURANCE FOR COMBINED SINGLE LIMIT COVERAGE OF \$500,000.







PRC 4158

NO SCALE **SITE MAP** T TYPICAL PIERHEAD SECTION AND CATUALK CATHALK DECKS 6223" LTD PROFILE 2500 West Lake Blvd. **LOCATION MAP NO SCALE** Exhibit A Lake PRC 4158 APN 084-121-008 Tahoe Ν Lake Tahoe **PLACER COUNTY** Sheet 2 of 2 This Exhibit is solely for purposes of generally defining the lease premises, and is not intended to be, nor shall it be construed as, a waiver or limitation of any State interest in the subject or any other property. rl 5/14/98 000202 CALENDAR PAGE. 006316 MINUTE PAGE.