This Calendar Item No. 27 was approved as Minute Item No. 27 by the California State Lands Commission by a vote of 3 to 2 at its 48,99 meeting.

# CALENDAR ITEM C19

A 4 4 4/13/99
PRC 7416.9
S 1 L. Fiack

#### RECREATIONAL PIER LEASE

#### APPLICANTS:

Richard C. Solari and Mary C. Solari as Trustees of the Solari Family Trust Under Agreement Dated June 30, 1982 527 St. Andrews Drive Aptos. California 95003

#### AREA, LAND TYPE, AND LOCATION:

Sovereign lands in Lake Tahoe, Meeks Bay, El Dorado County.

#### **AUTHORIZED USE:**

Continued use and maintenance of a pier, boat lift, and two mooring buoys, as shown on the attached Exhibit A.

#### LEASE TERM:

Ten years, beginning May 26, 1999.

#### CONSIDERATION:

No monetary consideration pursuant to Public Resources Code section 6503.5.

#### **SPECIFIC LEASE PROVISIONS:**

#### Insurance:


Liability insurance in the amount of no less than \$300,000.

#### Other:

This lease is conditioned on Lessee's obtaining authorization from the Tahoe Regional Planning Agency (TRPA) for the mooring buoys within two years from the effective date of the authorization of the buoys by the Commission.

#### OTHER PERTINENT INFORMATION:

1. Pursuant to the Commission's delegation of authority and the State CEQA Guidelines (Title 14, California Code of Regulations, section 15061), the staff has determined that this activity is exempt from the requirements of the CEQA as a categorically exempt project. The project is exempt under



### CALENDAR ITEM NO. C19 (CONT'D)

Class 1, Existing Facilities; Title 2, California Code of Regulations, section 2905 (a)(2).

Authority: Public Resources Code section 21084 and Title 14, California Code of Regulations, section 15300 and Title 2, California Code of Regulations, section 2905.

2. This activity involves lands identified as possessing significant environmental values pursuant to Public Resources Code sections 6370, et seq. Based upon the staff's consultation with the persons nominating such lands and through the CEQA review process, it is the staff's opinion that the project, as proposed, is consistent with its use classification.

#### **FURTHER APPROVALS REQUIRED:**

Tahoe Regional Planning Agency (Buoys)

#### **EXHIBIT:**

A. Site and Location Map

#### PERMIT STREAMLINING ACT DEADLINE:

N/A

#### RECOMMENDED ACTION:


IT IS RECOMMENDED THAT THE COMMISSION:

#### **CEQA FINDING:**

FIND THAT THE ACTIVITY IS EXEMPT FROM THE REQUIREMENTS OF THE CEQA PURSUANT TO TITLE 14, CALIFORNIA CODE OF REGULATIONS, SECTION 15061 AS A CATEGORICALLY EXEMPT PROJECT, CLASS 1, EXISTING FACILITIES; TITLE 2, CALIFORNIA CODE OF REGULATIONS, SECTION 2905 (a) (2).

#### SIGNIFICANT LANDS INVENTORY FINDING:

FIND THAT THIS ACTIVITY IS CONSISTENT WITH THE USE CLASSIFICATION DESIGNATED BY THE COMMISSION FOR THE LAND PURSUANT TO PUBLIC RESOURCES CODE SECTIONS 6370, ET SEQ.



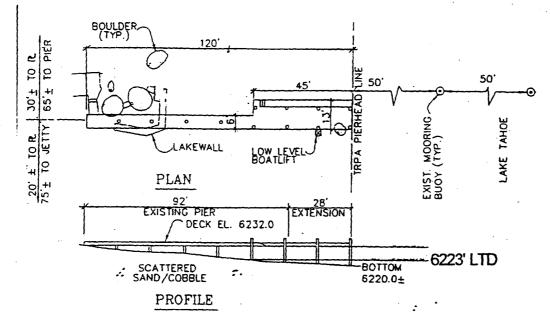
### CALENDAR ITEM NO. C19 (CONT'D)

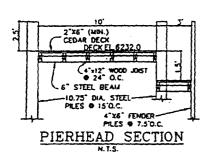
#### **AUTHORIZATION:**

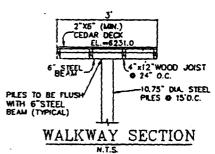
AUTHORIZE ISSUANCE TO RICHARD C. SOLARI AND MARY C. SOLARI, AS TRUSTEES OF THE SOLARI FAMILY TRUST UNDER AGREEMENT DATED JUNE 30, 1982 OF A TEN-YEAR RECREATIONAL PIER LEASE, BEGINNING MAY 26, 1999, FOR CONTINUED USE AND MAINTENANCE OF A PIER, BOAT LIFT AND TWO MOORING BUOYS ON THE LAND SHOWN ON EXHIBIT A, ATTACHED AND BY THIS REFERENCE MADE A PART HEREOF; NO MONETARY CONSIDERATION PURSUANT TO PUBLIC RESOURCES CODE SECTION 6503.5; LIABILITY INSURANCE IN THE AMOUNT OF NO LESS THAN \$300,000.

## NO SCALE

# SITE MAP







8453 Meeks Bay Ave.

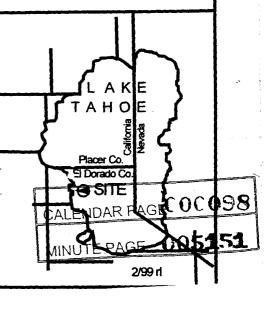
# NO SCALE

# **LOCATION MAP**

# Lake Tahoe Sugar Pine Point Heeks Bay SITE

This Exhibit is solely for purposes of generally defining the lease premises, and is not intended to be, nor shall it be construed as, a waiver of limitation of any state interest in the subject or any other property.

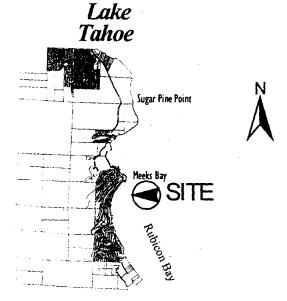
Exhibit A WP 7416 APN 016-091-16 Lake Tahoe EL DORADO COUNTY Sheet 1 of 2



# SITE MAP NO SCALE DAUGHTERS EXIST PIER APN JOROAN 59 Buoys EXIST. BOATHOUSE AND MARINE RAILWAY 8453 Meeks Bay Ave.

#### NO SCALE

# **LOCATION MAP**



This Exhibit is solely for purposes of generally defining the lease premises, and is not intended to be, nor shall it be construed as, a waiver of limitation of any state interest in the subject or any other property.

Exhibit A WP 7416 APN 016-091-16 Lake Tahoe EL DORADO COUNTY Sheet 2 of 2

