MINUTE ITEM  $C \leq S$ was approved as Minute Item No.  $\leq S$  by the State Lands Commission by a vote of 3to 0 at its 6-30-92meeting.

CAL NDAR ITEM

C 1 5

S 11

A 19

06/30/92 PRC 7593 Plummer

## AMEND GENERAL LEASE - PUBLIC AGENCY USE

#### APPLICANT:

City of Foster City Estero Municipal Improvement District c/o Mr. Rick Navarro 610 Foster City Boulevard Foster City, California 94404

#### AREA, TYPE LAND AND LOCATION:

Two parcels, 7235 square feet and 5,878 square feet, respectively, filled and unfilled sovereign land in Foster City, San Mateo County.

LAND USE:

Levee improvements and pathway system for the City of Foster City, Estero Municipal Improvement District.

#### TERMS OF ORIGINAL LEASE:

Lease period:

Forty-nine (49) years beginning October 1, 1991.

# PROPOSED LEASE AMENDMENT:

Amend the lease by including an additional 1.11-acre parcel within the lease area.

## CONSIDERATION:

The public use and benefit, with the State reserving the right at any time to set a monetary rental if the Commission finds such action to be in the State's best interest.

BASIS FOR CONSIDERATION: Pursuant to 2 Cal. Code Regs. 2003.

CALENDAR PAGE	223
MINUTE PAGE	~_25



CALENDAR ITEM NOC 15 (CONT'D)

# PREREQUISITE CONDITIONS, FEES AND EXPENSES: Filing and processing fees have been received.

# STATUTORY AND OTHER REFERENCES:

A. P.R.C.: Div. 6, Parts 1 and 2; Div. 13.

B. Cal. Code Regs.: Title 2, Div. 3; Title 14, Div. 6.

#### AB 884: N/A

# OTHER PERTINENT INFORMATION:

- 1. At the time of the original application for the abovereferenced lease, the City of Foster City inadvertently omitted a 1.11-acre parcel of State sovereign land from their request of parcels to be leased. This parcel is a key part of the City's overall levee improvement and pathway system. The City now requests that the original lease be amended to include this parcel.
- 2. This activity involves lands identified as possessing significant environmental values pursuant to P.R.C. 6370, et seq. Based upon the staff's consultation with the persons nominating such lands and through the CEQA review process, it is the staff's opinion that the project, as proposed, is consistent with its use classification.
- 3. A Negative Declaration was prepared and adopted for this project by the City of Foster City. The State Lands Commission's staff has reviewed such document.

#### APPROVALS OBTAINED:

City of Foster City, Regional Water Quality Control Board, and United States Army Corps of Engineers.

#### FURTHER APPROVALS REQUIRED:

San Francisco Bay Conservation and Development Commission (SFBCDC)

#### EXHIBITS:

- A. Land Description
- B. Location Map
- C. Notice of Determination
- D. City Resolution P-92-72

CALENDAR PAGE 229

-2-

CALENDAR ITEM NO.C 1 5 (CONT'D)

# IT IS RECOMMENDED THAT THE COMMISSION:

- 1. FIND THAT THIS ACTIVITY IS CONSISTENT WITH THE USE CLASSIFICATION DESIGNATED FOR THE LAND PURSUANT TO P.R.C. 6370, ET SEQ.
- 2. FIND THAT A NEGATIVE DECLARATION, SCH NO. 92043064, WAS PREPARED AND ADOPTED FOR THIS PROJECT BY CITY OF FOSTER CITY AND THAT THE COMMISSION HAS REVIEWED AND CONSIDERED THE INFORMATION CONTAINED THEREIN.
- 3. AMEND THE DESCRIPTION OF THE LEASE PREMISES IN LEASE PRC 7593 TO INCLUDE THE 1.11-ACRE PARCEL OF LAND DESCRIBED IN EXHIBIT "A" ATTACHED AND BY REFERENCE MADE A PART HEREOF.
- 4. ALL OTHER TERMS AND CONDITIONS OF THE LEASE REMAIN IN FULL FORCE AND EFFECT.

230 CALENDAR PAGE 1,4 53 INUTE PAGE .

# **EXHIBIT "A"**

# LAND DESCRIPTION

Portions of that Parcel 14881 and Parcel 14882 of land described in the deeds to the California State Lands Commission recorded March 27, 1972 in Volume 6116, page 528, and recorded February 7, 1973 in Volume 6320, page 528, Official Records of San Mateo County, said portion being more particularly described as follows:

COMMENCING at a brass cap monument set in concrete at the northeast corner of the subdivision shown on that subdivision map entitled Mariner's Island Unit No. 2, recorded in Volume 64 of Maps, at pages 31-35, San Mateo County Records; thence S 88°30'55" E 1133.78; thence along a tangent curve concave to the right, with a radius of 1282.70 feet, through a central angle of 06°25'10"; and arc distance of 143.71 feet; thence S 82°05'45" E, 1011.99 feet; thence N 07°54'15" E, 122.00 feet; thence S 82°05'45" E, 650.00 feet; N 07°54'15" E, 78.00 feet; thence along a curve concave to the left from a tangent that bears S 82°05'45" E, with a radius of 1382.61 feet, through a central angle of 5°46'56", and arc distance of 139.53 feet to the TRUE POINT OF BEGINNING, thence along the following courses:

1. Continuing along last said curve, with a radius of 1382.61 feet, through a central angle of 21°21'34", and arc distance of 515.43 feet; thence

2.N 37°22'25" W, 16.04 feet to a point on the agreed mean high tide line on the bayward slope of the levez; as said agreed mean high tide line is established, defined and described in Exhibits A and B of the "Boundary Agreement and Quitclaims" Agreement (1) recorded March 27, 1972, in Volume 6116, Page 528, Agreement (2) recorded February 7, 1973, in Volume 6320, Page 528: thence along mean high tide line, the following 36 courses:

män-	due mie, me tonowing 5	o comses:
1.	N. 43°18'13" E.,	26.25 feet, thence
2.	N. 60°28'27" E.,	100.00 feet, thence
3.	N. 69°01'02" E.,	50.48 feet, thence
4.	<u>N. 64°42'34" E.,</u>	125.26 feet, thence
5.	N. 56°01'08" E.,	125.48 feet, thence
6.	N. 65°01'37" E.,	327.68 feet, thence
7.	N. 68°38'34" E.,	175.01 feet, thence
8.	N. 71°48'08" E.,	150.33 feet, thence
9.	N. 67°04'17" E.,	250.03 feet, thence
10.	N. 71°11'36" E.,	125.20 feet, thence
11.	N. 64°56'06" E.,	150.21 feet, thence
12.	N. 61°08'44" E.,	151.08 feet, thence
13.	N. 63°10'54" E.,	85.80 feet, thence
14.	N. 68°22'52" E.,	89.74 feet, thence
15.	N. 40°51'20" E.,	165.28 feet, thence
16.	N. 63°26'25" E.,	61.14 feet, thence
17.	N. 53°35'28" E.,	49.71 feet, thence
18.	N. 24°46'31" E.,	28.64 feet, thence
19.	N. 53°07'48" E.,	25.00 feet, thence
20.	N. 71°33'54" E.,	26.88 feet, thence
21.	N. 48°39'08" E.,	49.95 feet, thence
22.	N. 66°56'55" E.,	25.54 feet, thence
23.	N. 79°52'31" E.,	42.66 feet, thence
24.	Easc	50.50 feet, thence
25.	S. 77°14'33" E.,	27.17 feet, thence
26.	N. 89°37'14" E.,	75.50 feet, thence

> CALENDAR PAGE INUTE PAGE .

PRC 7593

27.	S. 77°35'33" E.,	25.60 feet, thence
28.	S. 83°44'11" E.,	41.25 feet, thence
29.	N. 64°06'47" E.,	75.58 feet, thence
30.	N. 75°39'02" E.,	22.19 feet, thence
31.	N. 69°18'57" E.,	52.38 feet, thence
32.	N. 61°51'30" E.,	
33.	N. 46°28'08" E.,	
34.		27.46 feet, thence
35.		24.17 feet, thence
36.	N. 71°00'00" E.,	
		of State Route 92; thence along said northwesterly
		bayward of said mean high tide line; thence along
last said line the following 3		
1.	S. 71°00'00" W.,	19.38 feet, thence

last said line the following 5.		
1.	S. 71°00'00" W.,	19.38 feet, thence
2.	S. 65°33'22" W.,	25.40 feet, thence
3.	S. 56°53'19" W.,	29.13 feet, thence
4.	S. 46°28'08" W.,	27.15 feet, thence
5.	S. 61°51'30" W.,	46.77 feet, thence
. 6.	S. 69°18'57" W.,	51.17 feet, thence
7.	S. 75°39'02" W.,	22.65 feet, thence
8.	S. 64°06'47" W.,	73.71 feet, thence
9.	N. 83°44'11" W.,	37.83 feet, thence
10.	N 77°35'33" W.,	26.18 feet, thence
11.	S. 89°37'14" W.,	75.47 feet, thence
12.	N. 77°14'33" W.,	27.14 feet, thence
13.	West	52.50 feet, thence
14.	S. 79°52'31" W.,	44.68 feet, thence
15.	S. 66°56'55" W.,	28.28 feet, thence
16.	S. 48°39'08" W.,	49.53 feet, thence
17.	S. 71°33'54" W.,	26.48 feet, thence
18.	S. 53°07'48" W.,	29.15 feet, thence
19.	S. 24°46'31" W.,	28.60 feet, thence
20.	S. 53°35'28" W.,	46.28 feet, thence
21.	S. 63°26'25" W.,	62.28 feet, thence
22.	S. 40°51'20" W.,	164.83 feet, thence
23.	S. 68°22'52" W.,	87.74 feet, thence
24.	S. 63°10'54" W.,	86.43 feet, thence
25.	S. 61°08'44" W.,	150.93 feet, thence
26.	S. 64°56'06" W.,	149.33 feet, thence
27.	S. 71°11'36" W.,	125.01 feet, thence
28.	S. 67°04'17" W.,	249.98 feet, thence
29.	S. 71°48'08" W.,	150.19 feet, thence
30.	S. 68°38'34" W.,	175.60 feet, thence
31.	S. 65°01'37" W.,	328.78 feet, thence
32.	S. 56°01'08" W.,	125.51 feet, thence
33.	S. 64°42'34" W.,	124.12 feet, thence
34.	S. 69°01'02" W.,	50.85 feet, thence
35.	S. 60°28'27" W.,	102.26 feet, thence
leaving last said line, the foll		
1.	S. 71°33'55" W.,	177.97 feet, thence
2.	S. 81°47'01" W.,	149.57 feet, thence
	S. 85°31'11" W.,	123.26 feet, thence


Ī	CALENDAR PAGE	222
ſ		

4.	N. 78°22'46" W.,	47.70 feet, thence
5.	N. 47°02'39" W.,	116.90 feet, thence
б.	S. 28°11'21" E.,	133.93 feet to the point of beginning

EXCEPTING THEREFROM any portion lying landward of the abovementioned agreed line.

# END OF DESCRIPTION

SCANNED AND REVISED APRIL 1992, BY LLB.



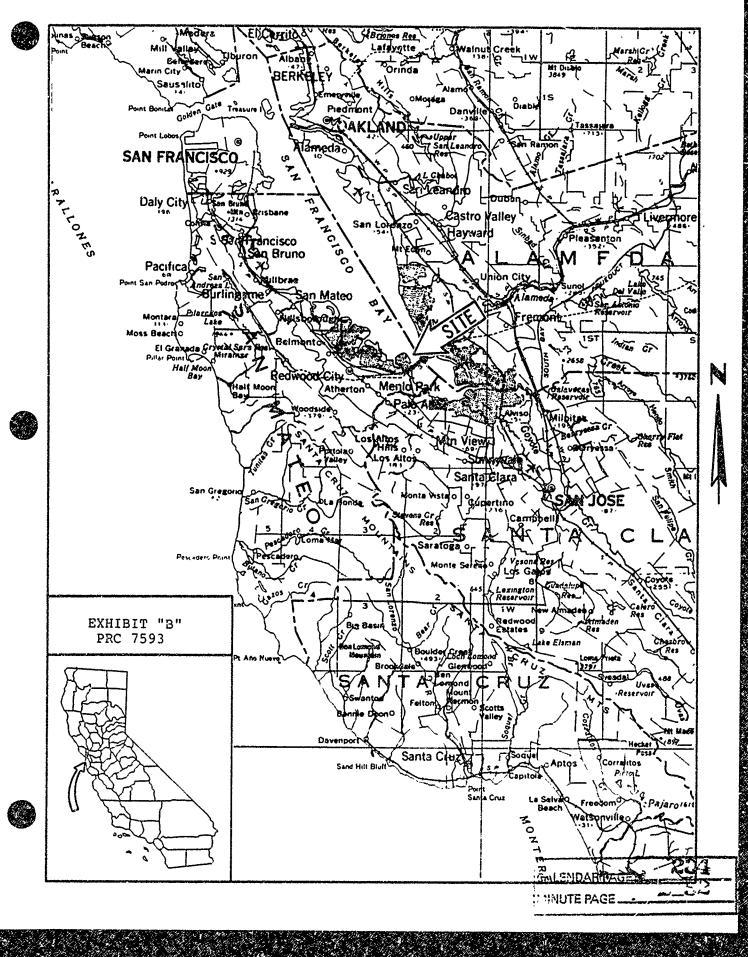


EXHIBIT C CITY OF FOSTER CITY, EMID

# Notice of Determination



- To: [4] Office of Planning and Research 1400 Tenth Street, Room 121 Sacramento, CA 95814
  - [4] County Clerk County of San Mateo

From: City of Foster City/EMID ENGORSEOSter City Boulevard FILED IN THE GRASCORTHEITY, CA 94404 SAN MATED COUNTY CLERK RECORDER OF SAN MATED COUNTY. CALIF.

JUN 0 5 1992

WARREN SLUCUM, County Clerk By <u>PATRICIA FISCHBACH</u> DEPUTY CLERK

Subject: DEPUTY CLEAK Filing of Notice of Determination in compliance with Section 21108 or 21152 of the Public Resources Code.

Project Title: EA-91-002A Negative Declaration of Environmental Impact for Levee

SCH #92043064	Laxmi Srinivas	(415) - 3491200	
State Clearinghouse Number	Lead Agency	Telephone	
(If applicable)	Contact Person		

Project Location (include county): \_\_\_\_\_ City of Foster City, County of San Mateo\_\_\_\_

project Description: Negative Declaration of Environmental Impact for improvement of approximately 500' of the perimeter levee system on the north side of East Third wand Lincoln Centre Drive to meet FEMA's minimum flood control criteria.

This is to advise that the City of Foster City (Lead Agency) has approved the above described project on  $\frac{6/1/92}{1}$  and has made the following determinations regarding the above described project:

- 1. The project [] will [X] will not have a significant effect on the environment.
- 2. [] An Environmental Impact Report [X] Negative Declaration was prepared for this project pursuant to the provisions of CEQA.
- 3. Mitigation measures [] were [k] were not made a condition of the approval of the project.
- 4. A statement of Overriding Considerations [] was [X] was not adopted for this project.
- 5. Findings [3] were [] were not made pursuant to the provisions of CEQA.

This is to certify that the [x] Negative Declaration [] Final EIR with comments and responses and record or project approval is available to the General Public at the Department of Planning and Development Services, City Hall, 610 Foster City Boulevard, Foster City, CA 94404

Signature: Alin Alamilia Da	ate:	6/4/92		
Ar Richard B. Marks Director of Planning		RECI	IVED	S
and Development Services		JUN	5 1992	
Date received for filing at OPR:		POSU	GWORKS	Aud
		UTE 64		~_53
		-	-	

## EXHIBIT D

# RESOLUTION NO. 92-72

A RESOLUTION OF THE CITY COUNCIL OF THE CITY OF FOSTER CITY APPROVING A NEGATIVE DECLARATION OF ENVIRONMENTAL IMPACT FOR IMPROVEMENTS TO APPROXIMATELY 500' OF THE PERIMETER LEVEE SYSTEM ON THE NORTH SIDE OF EAST THIRD AVENUE BETWEEN FOSTER CITY BOULEVARD AND LINCOLN CENTRE DRIVE TO MEET THE FEDERAL EMERGENCY MANAGEMENT AGENCY'S (FEMA) MINIMUM FLOOD CONTROL CRITERIA – CITY OF FOSTER CITY – EA-91-002A – SCH #92043064

#### CITY OF FOSTER CITY

WHEREAS, the Federal Emergency Management Agency (FEMA) notified the City that unless the perimeter levee system is raised to meet FEMA's minimum flood control criteria, Foster City would be reclassified to be in a flood zone which would result in economic hardship for property owners and require higher floor levels in new or modified buildings; and

WHEREAS, the City proposed the necessary improvements for the subject site to meet FEMA's minimum flood\_control criteria; and

WHEREAS, the Planning Division has prepared an Initial Study (EA-91-002A) in accordance with Sections 15063 and 15070 of the State CEQA Guidelines and the Foster City Environmental Review Guidelines; and

WHEREAS, the Director of Planning and Development Services has made a finding that there are no significant adverse environmental impacts due to the revised project and therefore prepared a Draft Negative Declaration consisting of the Initial Study documenting the finding of no significant impacts; and

WHEREAS, the City Council has reviewed and considered the Initial Study (EA-91-002A) in accordance with Section 15063 of the State CEQA Guidelines and the Foster City Environmental Review Guidelines; and

WHEREAS, the Planning Commission recommended approval of the Negative Declaration on May 21, 1992; and

WHEREAS, a Notice of Public Hearing was duly posted for consideration of the Negative Declaration at the City Council meeting of June 1, 1992 and on said date, the Public Hearing was opened, held and closed.

NOW, THEREFORE, BE IT RESOLVED that the City Council finds:

- 1. The request satisfies the requirements of State law and regulations in respect thereto; and
- 2. That after careful evaluation of the Initial Study and the June 10, 1991 report by Kleinfelder and the letter dated July 15, 1991 by Kleinfelder Inc. to staff, the City Council has determined that there would be no potential significant adverse environmental impacts due to the revised project.

Ann Vigileos, Deputy City Clerk of the City of Foster City, does hereby certify that the foregoing is a full, true and correct copy of the document it purports to be, which document is on file in the Office of the City Clerk.

Ank Vigileos, Deputy City-Blerk 6-9-92 Date

Resolution No. 92-72 ·



The revised proposal would continue to provide public access to the Bay and additional access points and other improvements would not be necessary at the subject site because the soil mound would have a slope which would be gentle enough for wildlife and people to negotiate; the construction activities would not significantly impact the wetlands; the project will avoid placing new fill into the Bay as defined by the San Francisco Bay Conservation and Development Commission (BCDC) and the recreational use of the levee would be maintained; access points, benches and public access signage are proposed in the vicinity of the subject site and will enhance public access to the Bay, eliminating the need for additional such improvements on the subject property.

BE IT FURTHER RESOLVED that the City Council of the City of Foster City hereby approves the Negative Declaration of Environmental Impact (EA-91-002A).

PASSED AND ADOPTED as a Resolution of the City Council of the City of Foster City at the <u>Regular Meeting</u> held on the <u>lst</u> day of <u>June</u>, 1992, by the following vote:


AYES:	Councilmen	Battaglia,	Bramlett,	Field,	Fitzgerald, and Mayor Chinn	
NOES:	None				Hayor Citilit	
ABSENT:	None					
ABSTAIN:	None					

ROGER CHINN, MAYOR

ATTEST:

3.

a Type THERESE TYREE, CITY CLERK



2