MINUTE ITEM This Calendar Item No. <u>C</u> was approved as Minute Item No. <u>2</u> by the State Lands Commission by a vote of <u>3</u> at its <u>1.33</u> (1) meeting.

CALENDAR ITEM

А

C 3 0

S 12

27

09/23/91 W 24716 PRC 7575 Grimmett

GENERAL PERMIT - PUBLIC AGENCY USE

APPLICANT:

Department of Fish and Game 1416 Ninth Street Sacramento, California 95814

AREA, TYPE LAND AND LOCATION:

A 13.8-acre parcel of State-owned land located in the Tuolumne River, four miles east of Waterford, Stanislaus County.

LAND USE:

Re-alignment of the river and the construction of gravel beds for the restoration of salmon spawning and nursery habitat and its maintenance.

TERMS OF PROPOSED PERMIT: Initial period: Fifteen (15) years beginning September 23, 1991.

CONSIDERATION:

The public use and benefit.

BASIS FOR CONSIDERATION: Pursuant to 2 Cal. Code Regs. 2003.

PREREQUISITE CONDITIONS, FEES AND EXPENSES: Filing fee and processing costs have been received.

STATUTCRY AND OTHER REFERENCES: A. P.R.C.: Div. 6, Parts 1 and 2; Div. 13.

B. Cal. Code Regs.: Title 3, Div. 3; Title 14, Div. 6.

AB 884:

02/25/92

-1-

CALENDAR PAGE	270
•	3309
CONUTE PAGE	2.000



CALENDAR ITEM NO.C 3 0 (CONT'D)

OTHER PERTINENT INFORMATION:

- 1. The Department of Fish and Game proposes to enhance chinook salmon spawning and rearing habitat in the Tuolumne River by realigning and reshaping a half-mile of river channel and floodplain. Since the construction of new Don Pedro Dam in 1970, spawning has declined significantly due to lower water flows and the loss of natural gravel spawning areas. Historic gravel floodplains are now "perched" above existing stream flow levels thereby eliminating the river's ability to naturally replenish gravel. This project is an attempt to restore some of the salmon spawning run in this river.
- 2. This activity involves lands identified as possessing significant environmental values pursuant to P.R.C. 6370, et seq. Based upon the staff's consultation with the persons nominating such lands and through the CEQA review process, it is the staff's opinion that the project, as proposed, is consistent with its use classification.
- 3. The Department of Fish and Game will be responsible for monitoring all impacts identified in the Negative Declaration, SCH NO. 91072068.
- 4. The Department of Fish and Game will send, to the Commission, copies of reports prepared on the results of the monitoring conducted for this project.

EXHIBITS:

- A. Land Description
- B. Location Map
- C. Notice of Determination

IT IS RECOMMENDED THAT THE COMMISSION:

- 1. FIND THAT THIS ACTIVITY IS CONSISTENT WITH THE USE CLASSIFICATION DESIGNATED FOR THE LAND PURSUANT TO P.R.C. 6370, ET SEQ.
- 2. FIND THAT A NEGATIVE DECLARATION, SCH NO. 91702068, WAS PREPARED AND ADOPTED FOR THIS PROJECT BY THE DEPARTMENT OF FISH AND GAME AND THAT THE COMMISSION HAS REVIEWED AND CONSIDERED THE INFORMATION CONTAINED THEREIN.

CALENDAR PAGE 271 MINUTE PAGE 3310

-2-

CALENDAR, ITEM NO.C 3 0 (CONT'D)

3. AUTHORIZE ISSUANCE TO DEPARTMENT OF FISH AND GAME OF A 15-YEAR GENERAL PERMIT - PUBLIC AGENCY USE BEGINNING SEPTEMBER 23, 1991; IN CONSIDERATION OF THE PUBLIC USE AND BENEFIT, FOR THE REALIGNMENT OF THE TUOLUMNE RIVER AND THE CONSTRUCTION OF GRAVEL BEDS FOR THE RESTORATION OF SALMON SPAWNING AND NURSERY HABITAT AND ITS MAINTENANCE ON THE LAND DESCRIBED ON EXHIBIT "A" ATTACHED AND BY REFERENCE MADE A PART HEREOF.

CALENDAR PAGE	272
	3311

EXHIBIT "A"

LAND DESCRIPTION


WO 24716

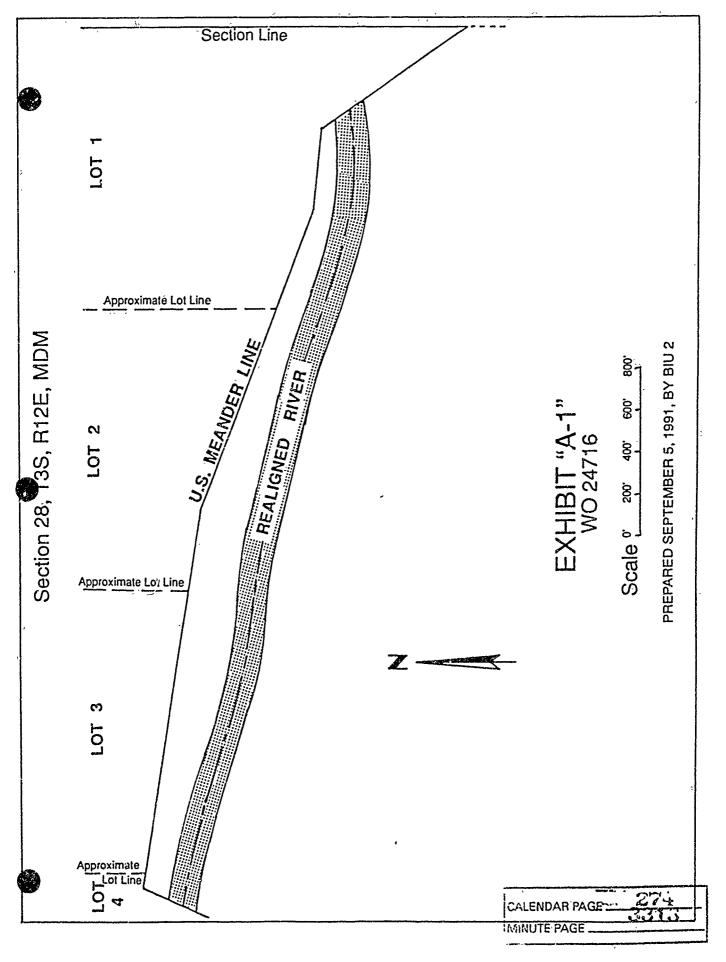
A strip of land 150 feet wide lying 75 feet on each side of a centerline being southerly of the meander line of Section 28, T3S, R12E, MDM, in Stanislaus County, California, as shown as "Realigned River" on attached drawing EXHIBIT "A-1", Prepared September 5, 1991.

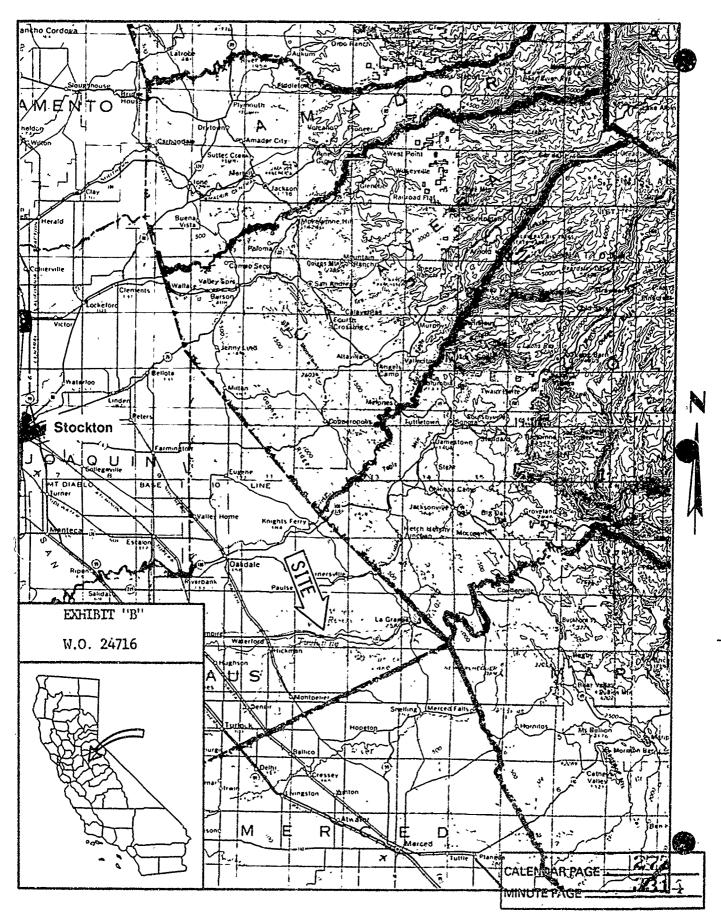
END OF DESCRIPTION

PREPARED SEPTEMBER 5, 1991 BY BIU 2.

1 2 m 2 m







1.1

Notice of Determination

Form C

то: <u>Х</u>	Office of Planning and Research
	1400 Tenth Street, Room 121
	Sacramento, CA 95814

From: (Public Age	ncy) <u>CA</u> Dept.	of fish &	Game	
1416 Ninth St	t., Room 125	1		

Sacramento, CA 95814

County Clerk	
County of <u>Stanislaus</u>	
912 11th Street	

Modesto, CA 95350

Subject:

Filing of Notice of Determination in compliance with Section 21108 or 21152 of the Public Resources Code.

<u>Tuolumne River</u>	Salmon Habitat	Enhancement	 	
Project Title			 ·····	,

91072068	James Hopelain	(916) 739-3931
State Clearinghouse Number	Lead Agency	Area Code/Telephone/Extension
(If submitted to Clearinghouse)	Contact Person	

Tuolumne River, 4 miles east of Waterford, CA in Stanislaus County Project Location (include county)

Project Description:

This project involves salmon spawning and nursery habitat enhancement within a one-half mile reach of the Tuoulmné River near Waterford, CA. The proposed project includes spawning gravel enhancement, reshaping some sections of river channel, and establishing riparian vegetation.

This is to advise that the <u>California Department of Fish and Game</u> has approved the above described project on <u>Exceed Agency</u> Responsible Agency

- $\frac{5-2\dot{c}-91}{(Date)}$ and has made the following determinations regarding the above described project:
 - 1. The project [] will will not] have a significant effect on the environment.
 - 2. An Environmental Impact Report was prepared for this project pursuant to the provisions of CEQA.

X A Negative Declaration was prepared for this project pursuant to the provisions of CEQA.

- 3. Mitigation measures [] were [Swere not] made a conditio of the approval of the project.
- 4. A statement of Overriding Considerations [] was [Zwas not] adopted for this project.
- 5. Findings [Awere were not] made pursuant to the provisions of CEQA.

This is to certify that the final EIR with comments and responses and record of project approval is available to the General Public at: 1416 Ninth Street, Room 1251, Sacramento, CA 95814

HA Saranh		8-26-91	Deputy Director
Signature (Public Agency)		Daté	Title
	FILED AND POSTED BY	Y	
Date received for filing at OPR:	AUG 2 7 1991	1917 bar	ENTERT CRAined Combor 1989
	GOVERNOR'S OFFICE OF PLANNING AND RESEARCH	: :	CALENDAR PAGE 276 MINUTE PAGE 3315

