MINUTE ITEM
This Calendar Item No. (1) (2) was approved as Minute Item No. (2) by the State Lands Commission by a vote of (3) at its (4) (2) (4) (1) meeting.

CALENDAR ITEM

A 2

C 20

09/23/91 W 24673 PRC 7573

S 2

N. Smith

#### GENERAL PERMIT - RIGHT-OF-WAY USE

#### APPLICANT:

American Telephone and Telegraph Company 4430 Rosewood Drive, Room 3696 Pleasanton, California 94588

#### AREA, TYPE LAND AND LOCATION:

A .31-acre parcel of tide and submerged land in the Russian River near Windsor, Sonoma County.

#### LAND USE:

Construction and maintenance of a fiber optic cable for telecommunications signals.

#### TERMS OF PROPOSED PERMIT:

Initial period:

Continuous use plus one (1) year beginning October 1, 1991.

#### CONSIDERATION:

Exempt by Law, Section 7901, Public Utilities Code.

#### PREREQUISITE CONDITIONS, FEES AND EXPENSES:

Filing fee, processing costs, and environmental analysis costs have been received.

#### STATUTORY AND OTHER REFERENCES:

- A. P.R.C.: Div. 6, Parts 1 and 2; Div. 13.
- B. Cal. Code Regs.: Title 3, Div. 3; Title 14, Div. 6.

#### AB 884;

:03/14/92

#### OTHER PERTINENT INFORMATION:

1. Pursuant to the Commission's delegation of authority and the State CEQA Guidelines (14 Cal. Code

-1-

	<del></del>
CALENDAR PAGE	172
MINUTE PAGE	2046
1	

## CALENDAR ITEM NO.C 2 ( (CONT'D)

Regs. 15025), the staff has prepared a Proposed Negative Declaration identified as EIR ND 568, State Clearinghouse No. 91073096. Such Proposed Negative Declaration was prepared and circulated for public review pursuant to the provisions of CEQA.

Based upon the Initial Study, the Proposed Negative Declaration, and the comments received in response thereto, there is no substantial evidence that the project will have a significant effect on the environment. (14 Cal. Code Regs. 15074(b))

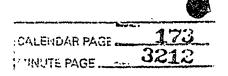
- 2. As part of a long distance telephone system, the Applicant proposes to install fiber optic cable from San Francisco to Point Arena. The crossing at the Russian River is the only portion of this project located on State-owned sovereign lands.
- 3. The annual rental value of the site is estimated to be \$100 which is the minimum rental for this type of lease.
- 4. This activity involves lands identified as possessing significant environmental values pursuant to P.R.C. 6370, et seq. Based upon the staff's consultation with the persons nominating such lands and through the CEQA review process, it is the staff's opinion that the project, as proposed, is consistent with its use classification.

#### EXHIBITS:

- A. Land Description
- B. Location Map
- C. Negative Declaration

#### IT IS RECOMMENDED THAT THE COMMISSION:

- 1. CERTIFY THAT A NEGATIVE DECLARATION, EIR ND 568, STATE CLEARINGHOUSE NO. 910703096, WAS PREPARED FOR THIS PROJECT PURSUANT TO THE PROVISIONS OF THE CEQA AND THAT THE COMMISSION HAS REVIEWED AND CONSIDERED THE INFORMATION CONTAINED THEREIN.
- 2. ADOPT THE NEGATIVE DECLARATION AND THE MITIGATION MONITORING PLAN AND DETERMINE THAT THE PROJECT, AS APPROVED, WILL NOT HAVE A SIGNIFICANT EFFECT ON THE ENVIRONMENT.



## CALENDAR ITEM NO. C 2 0 (CONT'D)

3. AUTHORIZE ISSUANCE TO AMERICAN TELEPHONE AND TELEGRAPH COMPANY OF A CONTINUOUS USE PLUS ONE (1) YEAR GENERAL PERMIT - RIGHT-OF-WAY USE BEGINNING OCTOBER 1, 1991, PURSUANT TO THE PROVISIONS OF SECTION 7901 OF THE PUBLIC UTILITIES CODES FOR THE CONSTRUCTION AND MAINTENANCE OF A FIBER OPTIC CABLE ON THE LAND DESCRIBED ON EXHIBIT "A" ATTACHED AND BY REFERENCE MADE A PART HEREOF.

-3-

#### LAND DESCRIPTION

A strip of tide and submerged land 20.00 feet wide, in the bed of the Russian River, Sonoma County, California, said strip being 10.00 feet on each side of the following described centerline:

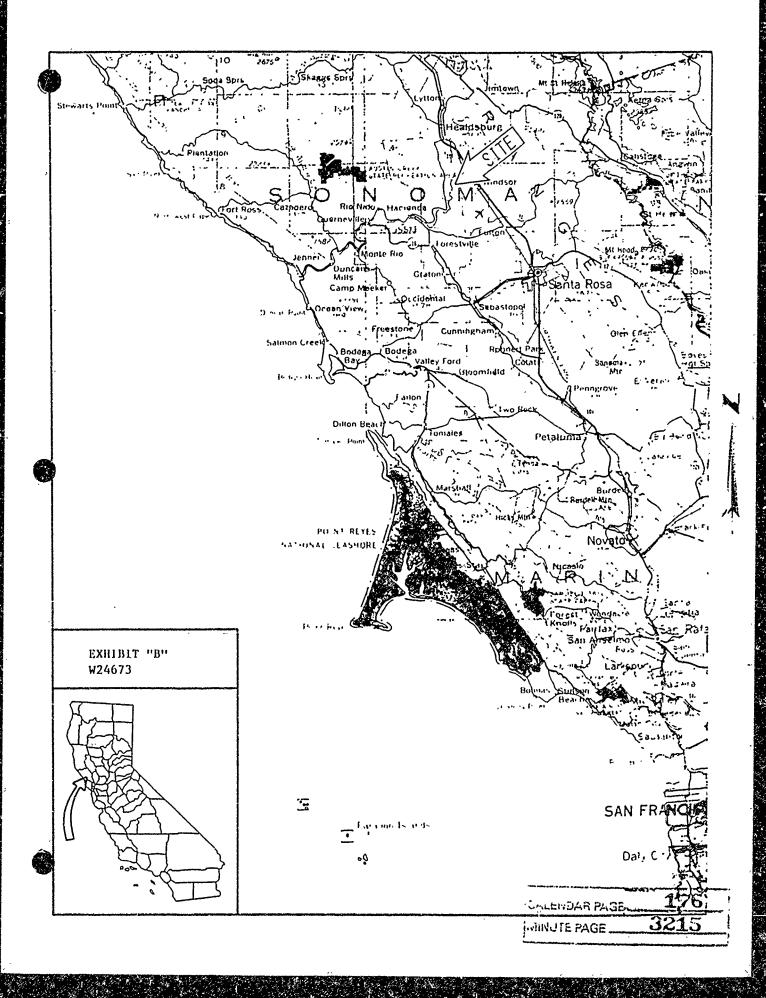
COMMENCING at a point, described in a deed recorded, Book 2940, page, 621, on March 11, 1975, said point being located at the westerly end of the northwesterly wing wall of the West Side Road bridge, crossing Storey Creek; thence N 67° 50' 20" E, 48.04 feet, to a point lying 5.0 feet more or less easterly of the easterly edge of the pavement of West Side Road; thence N 75° 02' 31" E, 215.49 feet; thence N°27° 13' 58" E, 70.68 feet; thence S 40° 52' 53" E, across Storey Creek, 151.04 feet; thence S 82° 46' 28" E, 201.66 feet; thence S 71° 24' 30" E, 533.40 feet; thence S 54° 41' 07" E, 162.59 feet; thence S 32° 36' 43" E, 41.97 feet; thence S 10° 03' 14" E, 140.05 feet; thence S 01° 28' 28" E, 175.26 feet; thence S 03° 31' 47" W, 156.32 feet; thence S 07° 11' 08" E, 110.79 feet; thence S 00° 28' 25" W, 168.31 feet, to and angle point at a bore site; thence N 88° 51' 36" E, 1531,94 to the westerly high bank of the Russian River, and the TRUE POINT OF BEGINNING of said strip of land; thence continuing N 88° 51' 36" E, 670.14 feet to the easterly high bank of said Russian River and the end of said strip of land; thence continuing N 88° 51' 36" E, 522.02 feet; thence S 89° 07' 56" E, 2123.94 feet more or less to the westerly rightof-way of East Side Road.

Note: The basis of all bearings are based on the California Coordinate System, Zone 2, and a field survey using Global Position Satellites.

#### END OF DESCRIPTION

REVISED SEPTEMBER, 1991 BY LLB

CALENDAR PAGE 175
MINUTE PAGE 3214



#### STATE LANDS COMMISSION

LEO T. McCARTHY, Lieutenant Governor GRAY DAVIS, Controller THOMAS W. HAYES, Director of Finance EXECUTIVE OFFICE 1807 - 13th Street Sacramento, CA 95814

CHARLES WARREN Executive Officer

August 28, 1991 File Ref.: W 24673 EIR ND: 568 SCH No. 91073096

## NOTICE OF PUBLIC REVIEW OF A PROPOSED NEGATIVE DECLARATION (SECTION 15073 CFR)

A Negative Declaration has been prepared pursuant to the requirements of the California Environmental Quality Act (Section 21000 et seq., Public Resources Code), the State CEQA guidelines (Section 15000 et seq., Title 14, California Code Regulations), and the State Lands Commission Regulations (Section 2901 et seq., Title 2, California Code Regulations) for a project currently being processed by the staff of the State Lands Commission.

The document is attached for your review. Comments should be addressed to the State Lands Commission office shown above with attention to the undersigned. All comments must be received by September 21, 1991.

Should you have any questions or need additional information, please call the undersigned at (916) 322-7813.

TED T. FUKUSHIMA

Division of Environmental Planning and Management

Attachment

MINUTE PAGE 3216

#### STATE LANDS COMMISSION

LEO T. McCARTHY, Lieutenant Governor AAY DAVIS, Controller OMAS W. HAYES, Director of Finance EXECUTIVE OFFICE 1807 - 13th Street Sacramento, CA 95814

CHARLES WARREN
Executive Officer

### PROPOSED NEGATIVE DECLARATION

EIR ND: 568 File: W 24673 SCH No. 91073096

Project Title:

WESTERN TERRITORY LIGHTGUIDE PROJECTS:

FIBER OPTIC CABLE PROJECT

Proponents:

American Telephone and Telegraph Company

Project Location:

A linear project from Point Arena, Mendocino County to City

and County of San Francisco.

Project Description:

Installation and operation of a fiber optic telecommunication

system -- a telephone system.

Contact Person:

Ted T. Fukushima

Telephone: 916/322-7813

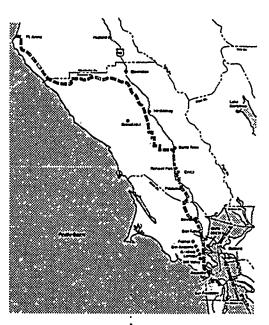
This document is prepared pursuant to the requirements of the California Environmental Quality Act (Section 21000 et seq., Public Resources Code), the State CEQA Guidelines (Section 15000 et seq., Title 14, California Code Regulations), and the State Lands Commission regulations (Section 2901 et seq., Title 2, California Code Regulations).

Based upon the attached Initial Study, it has been found that:

/\_/ this project will not have a significant effect on the environment.

/X/ mitigation measures included in the project will avoid potentially significant effects.

CALENDAR PAGE - 3217



American Telephone and Telegraph Company

# Western Territory Lightguide Projects: Fiber Optic Cable Project -Point Arena to San Francisco

Negative Declaration


SCH#91073096

California State Lands Commission

August 1991

**EIP** Associates





## AMERICAN TELEPHONE AND TELEGRAPH COMPANY (AT&T)

#### WESTERN TERRITORY LIGHTGUÎDE PROJECTS FIBER OPTIC CABLE PROJECT POINT ARENA TO SAN FRANCISCO

**ÎNITIAL STUDY** 

August 1991

Prepared for:

CALIFORNIA STATE LANDS COMMISSION

Prepared by:

EIP Associates 150 Spear Street, Suite 1500 San Francisco, California 94105

## TABLE OF CONTENTS

INTI	RODUCTION		Pag
1.		DESCRIPTION	_
1.			1-
		ct Location	1-
		ct Need and Objectives Optic Technology	1-1
		ct Description	1-1 1-1
		its and Required Approvals	1-3:
2.	ENVIRONM	ENTAL REVIEW	2-:
3.	ENVIRONM	ENTAL IMPACT ASSESSMENT CHECKLIST FORM	3-1
4.	DISCUSSIO	N OF ENVIRONMENTAL EVALUATION	4-1
5.	MIŢIGATIO	N MEASURES/MITIGATION MONITORING	
6.	INTÍIAL CO	INSULTATION AND COORDINATION	5-1
APPI	ENDICES		
	Appendix A:	List of Creek Crossings	A-1
	Appendix B:	Traffic Control Procedures	C-1
	Appendix C:	Cultural Resources Survey, List of Materials Consulted	D-1
	Appendix D:	Typical Construction Contract Specifications for Materials and Procedures	E-1
	Appendix E:	Mitigation Monitoring	F-1
	Appendix F:	Response to Correspondence Received on the AT&T Fiber Optic Cable Project Initial Study, Point Arena to San Francisco	F-1

ALERDA HAGES 181

90086

## LIST OF FIGURES

Figure		
1-1	Regional Location Map	1-2
1-2	Point Arena to Santa Rosa Portion	1-3
1-3	Santa Rosa to San Francisco Portion	1-5
1-4	Cable Route Photographs	1-12
1-5	Cable Route Photographs	1-13
1-6	Cable Route Photographs	1-14
1-7	Cable Route Photographs	1-15
1-8	Cable Route Photographs	1-16
1-9	Cable Route Photographs	1-17
1-10	Cable Route Photographs	1-18
1-11	Cross Sections	1-20
1-12	Cross Section	1-21
1-13	Cross Section	1-22
1-14	Typical Profile of Conventional Bore Under Stream	1-23
1-15	Schematic of a Cable Plow Arrangement	1-24
1-16	Typical Trench Excavation by Excavator	1-25
1-17	Typical Signal Regenerator Station Installation	1-28

90086

CALE LOVE PAGE 3182

### LIST OF TABLES

Table		Page
1-1	Fiber Optic Cable Right-of-Way Components	1-10
4-1	Number of Oak Trees With Canopies Intersecting the Proposed Conduit/Cable Route in the Vicinity of the Russian River Crossing	4-12
4-2	Unique, Rare or Endangered Species Known to Occur	4-13

CALENDAR PAGE 183

90086

iii

## THE COMPLETE AT&T NEGATIVE DECLARATION

IS ON FILE AT THE

STATE LANDS COMMISSION,

1807 - 13TH STREET, SACRAMENTO, CALIFORNIA

CALENDAR PAGE 3223