MINUTE ITEM
This Calendar Hern No. (1)
was approved as Minute Item
No. (2)
by the State Lands
Compission by a vote of (3)
to (4)
meeting.

CALENDAR ITEM

A 2

C 0 3

S 2

02/06/91 W 24608 PRC 7489 J. Ludlow

# PUBLIC AGENCY PERMIT AND APPROVAL OF RIGHT-OF-WAY MAP

#### APPLICANT:

California Department of Transportation District 1 Attn: Tom Georgeson P. O. Box 3700 Eureka, California 95502-3700

# AREA, TYPE LAND AND LOCATION:

An approximate 0.529-acre parcel of sovereign land located in the bed of Little River, Humboldt County.

## LAND USE:

Highway purposes pursuant to Section 101.5 of the Streets and Highways Code, specifically to widen the existing southbound bridge at Highway 101 over Little River, three miles south of Trinidad, Humboldt County.

# TERMS OF PROPOSED PERMIT:

Indefinite period from date the permit is approved on behalf of the State Lands Commission.

# CONSIDERATION:

As set forth by Section 101.5, Streets and Highways Code and the public use and benefit.

# BASIS FOR CONSIDERATION:

Pursuant to 2 Cal. Code Regs. 2003.

CALENDAR PAGE U7
MINUTE PAGE 120

# CALENDAR ITEM NO.C 0 3 (CONT'D)

## STATUTORY AND OTHER REFERENCES:

- A. P.R.C.: Div. 6, Parts 1 and 2; Div. 13.
- B. Cal. Code Regs.: Title 3, Div. 3; Title 14, Div. 6.
- C. Section 101.5 of the Streets and Highways Code.

### AB 884:

N/A

## OTHER PERTINENT INFORMATION:

- 1. A Coastal Commission Permit, No. 1-90-205, was issued for this project by the Coastal Commission on October 10, 1990.
- 2. The attached environmental analysis document, Exhibit "C", was certified for this project by the Coastal Commission under its certified program (14 Cal. Code Regs. 15251(c).
- 3. Staff has reviewed the document and determined that the conditions, as specified in 14 Cal. Code
  Regs. 15253(b), have been met to enable the Commission to use the environmental analysis document certified by the Coastal Commission as an EIR substitute in order to comply with the requirements of CEQA.
- 4. This project will widen the southbound Highway 101 bridge by ten (10) feet on the west side and by five (5) feet on the east side. The project will also expand the existing road shoulders from two (2) feet in width to five and ten feet in width. The new road shoulders are necessary to bring the bridge into compliance with current design standards and to provide a safer road shoulder for bicyclists; to provide for a breakdown lane; and to provide room for evasion in the event of vehicle breakdown on the bridge.
- 5. The annual rental value of the site is estimated to be \$800.

CALENDAR PAGE U8
MINUTE PAGE 121

# CALENDAR ITEM NO. C 03 (CONT'D)

#### APPROVALS OBTAINED:

Department of Fish and Game, California Coastal Commission, and the United States Army Corps of Engineers.


## EXHIBITS:

- A. Land Description
- B. Location Map
- C. Coastal Commission Notice of Permit and Proposed Adoption of Findings

### IT IS RECOMMENDED THAT THE COMMISSION:

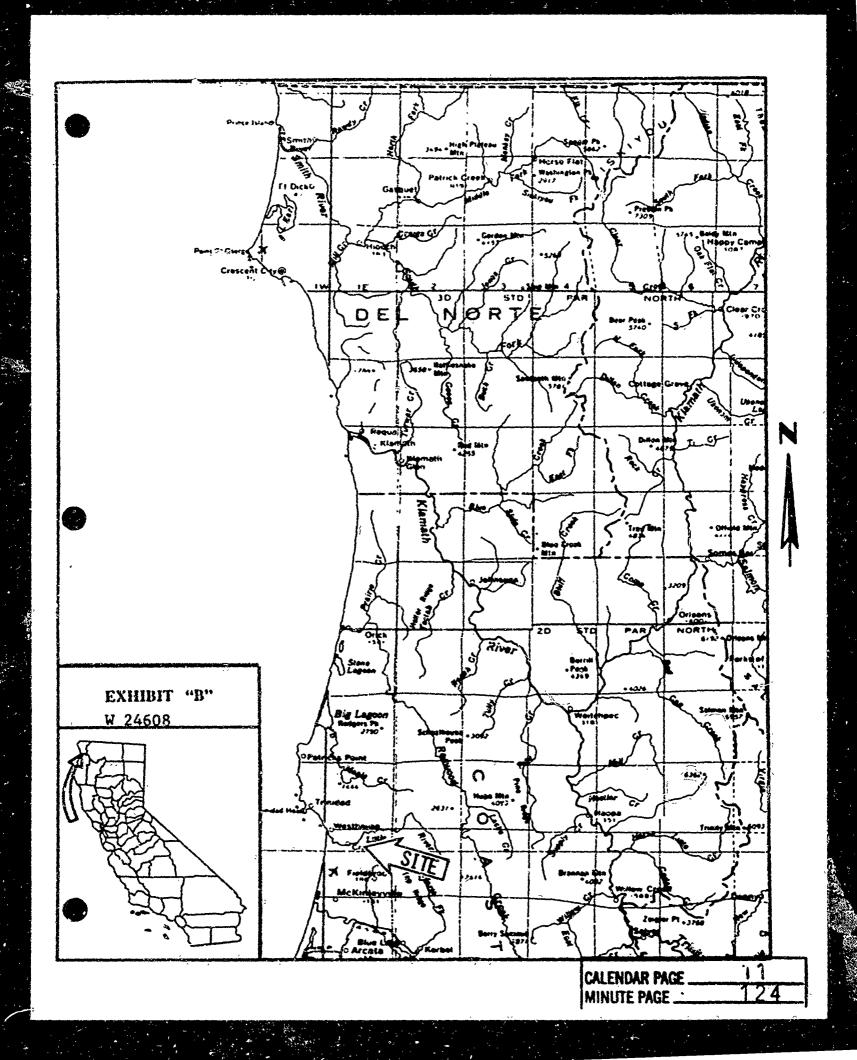
- 1. FIND THAT AN ENVIRONMENTAL ANALYSIS DOCUMENT (COASTAL COMMISSION PERMIT NO. 1-90-205), WAS CERTIFIED FOR THIS PROJECT BY THE CALIFORNIA COASTAL COMMISSION UNDER ITS CERTIFIED PROGRAM [14 CAL.CODE REGS. 15251(c)]; THAT THE STATE LANDS COMMISSION HAS REVIEWED SUCH DOCUMENT; AND THAT THE CONDITIONS SPECIFIED IN 14 CAL CODE REGS. 15253(b) HAVE BEEN MET.
- 2. DETERMINE THAT THE PROJECT, AS APPROVED, WILL NOT HAVE A SIGNIFICANT EFFECT ON THE ENVIRONMENT.
- 3. APPROVE THE RIGHT-OF-WAY MAP FILED BY CALIFORNIA DEPARTMENT OF TRANSPORTATION PURSUANT TO SECTION 101.5 OF THE STREETS AND HIGHWAYS CODE AND AUTHORIZE ISSUANCE TO CALIFORNIA DEPARTMENT OF TRANSPORTATION OF A PUBLIC AGENCY PERMIT FOR AN INDEFINITE PERIOD FROM THE DATE THE PERMIT IS APPROVED ON BEHALF OF THE STATE LANDS COMMISSION FOR HIGHWAY PURPOSES ON THE LAND DESCRIBED ON EXHIBIT "A" ATTACHED AND BY REFERENCE MADE A PART HEREOF.

CALENDAR PAGE U9
MINUTE PAGE 122




. . . >:

\*



# CALIFORNIA COASTAL COMMISSION

NORTH COAST AREA



45 FREMONT STREET, SUITE 2000 SAN FRANCISCO, CA SALOS-ALIE (415) 904-5250



### IMPORTANT PUBLIC HEARING NOTICE

### FINDINGS

### 1-90-205 CALTRANS, HUMBOLDT COUNTY

Caltrans granted permit with conditions to Widen southbound bridge by 15 feet and construct two temporary access roads, at Highway 101 over Little River, 3 miles south of Trinidad, Humboldt County.

### HEARING DATE AND LOCATION:

DATE:

Friday, February 8, 1991

TIME:

Meeting begins at 9:00 a.m., Item 6b

PLACE:

Cathedral Hill Hotel Van Ness and Geary

San Francisco

(415) 776-8200

### HEARING PROCEDURES:

People wishing to testify on these matters may appear at the hearing or may present their concerns by letter to the Commission on or before the hearing date. Copies of all correspondence will be provided to the Commission if received a minimum of three working days prior to the public hearing. Written comments may be of any length; oral testimony may be limited to 5 minutes or less for each speaker, depending on the number wishing to be heard.

No one can predict how quickly the Commission will complete agenda items or how many will be postponed to a later date. The Commission begins each session at the time listed and considers each item in order, except in extraordinary circumstances. Staff at the appropriate commission office can give you more information prior to the hearing date and you can call the staff at the hearing location for last-minute information.

Questions regarding the report or the hearing should be directed to Bob Merrill at the above address.

/prb A4: 4/88 4221P