MINUTE ITEM This Calendar Iter ha was approved as m.sure Item No. \_\_\_\_\_\_ by the State Lands Commission by a vote of to \_\_\_\_\_\_ at its \_\_\_\_\_\_ meeting. 10 A

CALENDAR ITEM

43

12/13/88 ₩ 40567 Nitsche

REQUEST FOR EXEMPTION FROM COMPETITIVE BID PROCEDURES FOR A SUBSURFACE OIL AND GAS LEASE ON COUNTY PROPERTY, CONTRA COSTA, COUNTY

**APPLICANT:** 

7

S

Ş

County of Contra Costa Public Works Department 255 Glacier Drive Martinez, California 94553-4897


AREA AND TYPE LAND:

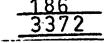
A 2.458 acre parcel of county land in Section 2, Township 1 North, Range 2 East, MDM, Contra Costa County.

#### BACKGROUND INFORMATION:

The TXO Production Corporation has requested Contra Costa County to enter into a subsurface oil and gas lease for County owned lands underlying Fairview Avenue near Brentwood. TXO Production Corp. has leased and has an option to lease acreage surrounding the 2.458-acre parcel of county land. Contra Costa County has requested to be exempted from competitive bidding procedures in order to negotiate a lease with TXO Production Corp. TXO Production Corp. has offered to lease this parcel of land and has agreed to pay Contra Costa County a royalty of 1/6th for any hydrocarbons produced from this lease, and \$50.00 per acre per year rent. Staff believes that the proposed terms are fair and reasonable.

-1-





#### CALENDAR ITEM NO. 43 (CONT'D)

STATUTORY AND OTHER REFERENCES: P.R.C. Section 7052 states in part:

> "The State Lands Commission may in its discretion exempt particular leases or operating agreements from the procedure required by this section and Section 7053 [competitive bidding procedures] where by reason of the small size of the property ..., such procedure would in the judgment of the State Lands Commission in the particular case be impractical".

Staff has reviewed the application of Contra Costa County for a subsurface negotiated oil and gas lease with TXO Production Corp. and has determined that it would be impractical for Contra Costa County to follow the competitive bidding procedures as outlined in Sections 7052 and 7053 of the California P.R.C. Because the parcel is small in size and its present use (county road) would not permit a drill site location, development would be required from adjoining lands.

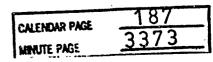
AB 884: N/A.

OTHER PERTINENT INFORMATION:

 Pursuant to the Commission's delegation of authority, staff concurs with the determination of Contra Costa County that this activity is exempt from the requirement of CEQA because the activity is not a "project" as defined by CEQA and the State CEQA Guidelines.

Authority: P.R.C. 21065 and 14 Cal. Code Regs. 15378.



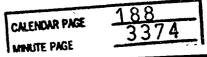


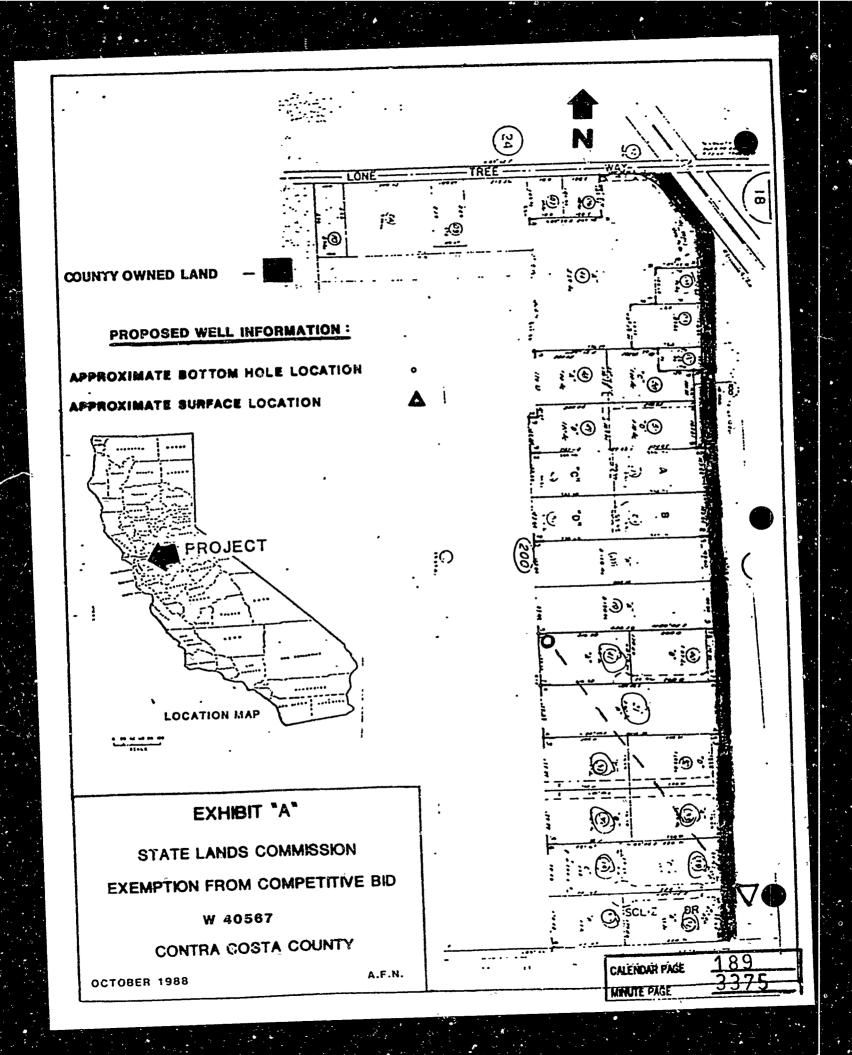
# CALENDAR ITEM NO. 43 (CONT'D)

EXHIBITS: A. Location Map. B. Legal Description. C. Local Approval.

## IT IS RECOMMENDED THAT THE COMMISSION:

- 1. FIND THAT THE COUNTY OF CONTRA COSTA, THE CEQA LEAD AGENCY, HAS DETERMINED THAT THE ACTIVITY IS EXEMPT FROM THE REQUIREMENTS OF THE CEQA PURSUANT TO 14 CAL. CODE REGS. 15061 BECAUSE IT IS NOT A PROJECT AS DEFINED BY P.R.C. 21065 AND 14 CAL. CODE REGS. 15378 AND THAT THE COMMISSION CONCURS.
- 2. APPROVE THE REQUEST OF THE COUNTY OF CONTRA COSTA FOR AN EXEMPTION FROM THE COMPETITIVE BIDDING REQUIREMENTS AS OUTLINED IN P.R.C. SECTIONS 7052 AND 7053, FOR A SUBSURFACE OIL AND GAS LEASE ON A COUNTY-OWNED 2.458 ACRE PARCEL LOCATED UNDER FAIRVIEW AVENUE, SECTION 2, TOWNSHIP 1 NORTH RANGE 2 EAST, MDM, CONTRA COSTA COUNTY.





W 40567

### EXHIBIT "B"

"Parcel description furnished by Contra Costa County"

Attached to and made a part of that certain Oil, Gas and Mineral Lease, dated 1987, between the COUNTY OF CONTRA COSTA, a political subdivision of the State of California, Lessor, and TXO Production Corporation, Lessee.

All that certain lot, piece, parcel or tract of land, situate, lying and being in the County of Contra Costa, State of California, and particularly described as follows; to wit:

Beginning at the South quarter corner of Section 2, Township 1 North, Range 2 East, M.D.B.&M., and running thence West 20.00 feet, thence N. 0° 04' East parallel to and 20.00 feet Westerly from the line between the lands of Cakebread and Gann, 2,450.39 feet, thence North 35° 38' West 228.86 feet, thence East 49.21 feet, thence South 35° 38' East thence South 0° 04' East 213.07 feet, West 2,463.27 feet, thence West 20.00 feet to the point of beginning containing 2.458 acres more or less.

Notwithstanding any provisions to the contrary contained herein this lease and all rights granted to Lessee thereunder are expressly limited to those depths lying below 500 feet below the surface of the leased land and Lessee shall not have the right to enter upon or use any portion of said lands lying above said depth.

0831C

	190
CALENDAR PAGE	337
MINETTE PAGE	557

Contra Costa County

Public Works Department 255 Glacier Drive Martinez, CA 94553 4897

EXHIBIT "C"

. November 14, 1988

Mr. Arthur Nitsche Mineral Resources Engineer State Land Commission 245 West Broadway, Suite 425 Long Beach, CA 90802

R/P - Fairview Avenue Oil and Gas Lease Proposal TXO Production Corp.

J. Mit haet Walford Public Works Director

Milton F. Kubic Deputy Director

Maurice E. Mitchell

Deputy Director

Dear Mr. Nitsche:

The leasing of the rather small area of land (2.5 acres) to TXO would not be considered a project subject to C.E.Q.A. requirements. When TXO files for an Oil and Gas Well Permit the County will file a Notice of Exemption for the drill site and subsequent operations under Categorical Exemption Class 3. My understanding from TXO is that this event is at least a month away.

Very truly yours,

logen it Fr

Roger H. Frost Real Property Agent

RF:rs nitsche.tll

CALENDAR PAGE	<u> <u> </u></u>
MINUTE PARF	3: