MINUTE ITEM

is Calendar Item No. 37was approved as Minute Item No. 31 by the State Lands Commission by a vote of 3to 0 at its 12/16/82meeting.

CALENDAK ITEM

2.7

12/16/82 W 503.944 W 8891 R. Ludlow J. Rusconi A. Scott PPC 6523 BLA 197


MODIFICATION OF PRIOR APPROVAL OF SETTLEMENT OF QUIET TITLE LITIGATION GUARD C. DARRAH V. SIATE OF CALIFORNIA ON A PORTION OF THE CALAVERAS RIVER IN THE CITY OF STOCKTON, SAN JOAQUIN COUNTY

BACKGROUND:

26

13

On April 10, 1978, a suit to quiet title was filed against the State in San Joaquin County Superior Court as Case No. 137481. This suit attempted to quiet title to a portion of the old channel of the Calaveras River which had been filled. This portion of the Calaveras River was historically tidal and had been severed due to the creation of a man-made realignment. Staff of the Commission and the office of the Attorney General began negotiations with Mr. Darrah in order to resolve the disputed title in this area without the need of lengthy, complex and expensive litigation. Prior forms of a proposed settlement were approved by the Commission on December 24, 1979 and January 26, 1981.



CALENDAR ITEM NO. 27 (CONTD)

CURRENT SITUATION:

An agreement has now been reached which staff believes will finally result in settlement of this litigation. Basically, the agreement calls for the State to release its interest in a portion of the filled section of the old channel of the Calaveras River. In return, the Darrahs will convey to the State fee title in Darrah Island and their access rights from the upland, subject to a life estate in Mr. Darrah. Darrah Island is approximately one acre in size and located downstream in the Calaveras River from the complaint parcel. It is surrounded by water with access from the nearby upland. Darrah Island is more suitable for public use and ownership than the filled old channel of the Calaveras River located within the complaint parcel. The State is also receiving quitclaims from the Darrahs to any interest which they may have in a portion of the present channel of the Calaveras River plus an acknowledgement of the public trust over all parts of the River which are adjacent to or flow over Darrah's property. Mr. Darrah will receive a 49-year permit for a 30-foot access easement which will be rent free for the life of Mr. Darrah or ten years whichever is the least, and the right to repair or to replace structures currently existing within the area described in Exhibit "AI".

All of the above terms and conditions of settlement are more fully contained in a proposed settlement agreement on file in the Sacramento office of the State Lands

This activity is situated on lands not identified as possessing significant environmental values pursuant to P.R.C. 6370.1.

AB 884:

EXHIBITS:

A. Lands cleared to Darrah (Trust Retained). A1. Trust Area. A2. Permit and Quitclaim to Darrah.

-2-

CALENDAR PAGE	100
MINUTE PAGE	3257



N/A.

CALENDAR ITEM NO. 27 (CONTD)

- в. Island granted to State.
- B1. Prescriptive access guitclaimed to Smate.
- B2. Parcels quitclaimed to State.
- B3. Parcel quitclaimed to State. C. Parcel Quitclaimed to State.
- D. Detailed Exhibit Map of Parcels.
- F. Site Map.
- IT IS RECOMMENDED THAT THE COMMISSION:
- FIND THAT THE PROPOSED SETTLEMENT AGREEMENT IS IN THE 1. BEST INTEREST OF THE STATE.
- 2. FIND THAT THE LAND AND INTERESTS IN LANDS TO BE RECEIVED BY THE STATE IS OF GREATER OR EQUAL VALUE WHEN COMPARED TO THE LAND AND INTERESTS IN LANDS BEING CLEARED TO PRIVATE PARTIES.
- 3. FIND AND DECLARE THAT THE LANDS BEING CLEARED HAVE BEEN IMPROVED, FILLED, AND RECLAIMED, AND HAVE THEREBY BEEN EXCLUDED FROM THE PUBLIC CHANNELS AND ARE NO LONGER AVAILABLE OR USEFUL OR SUSCEPTIBLE OF BEING USED FOR NAVIGATION AND FISHING, AND ARE NO LONGER, IN FACT, TIDELANDS OR SUBMERGED LANDS AND THEREFORE PURSUANT TO THE TERMS OF THE AGREEMENT ARE FREED FROM THE PUBLIC TRUST FOR NAVIGATION AND FISHING.
- AUTHORIZE THE EXECUTION AND RECORDATION ON BEHALF OF 4. THE COMMISSION OF A SETTLEMENT AND EXCHANGE AGREEMENT BETWEEN GUARD C. DARRAH AND LOIS DARRAH AND THE STATE IN SUBSTANTIALLY THE FORM OF THE AGREEMENT ON FILE IN THE OFFICE OF THE COMMISSION.
- AUTHORIZE THE STAFF OF THE STATE LANDS COMMISSION AND 5. THE OFFICE OF THE ATTORNEY GENERAL TO TAKE ALL FURTHER STEPS NECESSARY TO IMPLEMENT THE TERMS AND PROVISIONS OF THIS AGREEMENT, INCLUDING, BUT NOT LIMITED TO, ISSUANCE OF A 49-YEAR PERMIT FOR ACCESS, RENI FREE FOR THE LIFE OF GUARD C. DARRAH OR TEN YEARS, WHICHEVER IS LESS, EXECUTION OF ALL DOCUMENTS, MAPS, DEEDS, TITLE AND ESCROW INSTRUCTIONS, CERTIFICATE OF ACCEPTANCE AND CONSENT TO RECORD AND APPEARANCES IN ANY LEGAL PROCEEDINCS CONSENT TO RECORD AND APPEARANCES IN ANY LEGAL PROCEEDINGS NECESSARY TO FINALIZE THE AGREEMENT.
- AUTHORIZE THE OFFICE OF THE ATTORNEY GENERAL TO FILE, 6. IN ANY PENDING ACTION TO QUIET TITLE BROUGHT BY THE DARRAH'S, OR IN AN' FUTURE ACTION TO QUIET TITLE BROUGHT

GALENDAR PAGE	107
MINUTZ PAGE	3258

CALENDAR ITEM NO. 27 (CONTD)

BY THE DARRAH'S PURSUANT TO THE PROPOSED EXCHANGE AGREEMENT, A DISCLAIMER BY THE STATE OF CALIFORNIA ON BEHALF OF THE STATE LANDS COMMISSION OF ANY RIGHT, TITLE OR INTEREST IN OR TO THOSE LANDS BEING CLEARED BY THE SETTLEMENT AGREEMENT.

7. FIND THAT THE PROPOSED EXCHANCE AGREEMENT IS IN SETTLEMENT OF TITLE AND BOUNDARY LITIGATION AND PROVISIONS OF CEQA ARE INAPPLICABLE.

-4-

CALENDAR PAGE	1:31
MINUTE PAGE	3259

EXHIBIT "A'

LAND DESCRIFTION

W 503.944

That portion of Section 5, Township 1 North, Range 6 East, Mount Diablo Base and Meridian, and a portion of Eaction 31, Township 2 North, Range 6 East, Mount Diablo Base and Meridian, and more par-

> COMMENCING at the steel axle monument at the intersection of River Drive with the center line of Wisconsin Avenue as said monument is shown on Sheet No. 3 of Calaveras Yacht and Country Club Estates, Unit No. 2, according to the Official Map thereof filed for record in Vol. 10 of Maps, page 124, San Joaquin County Records; thence along River Drive as shown on above mentioned map; as follows: North 43°30' East 72.00 feet to an iron bolt; North 15°30' East 550.50 feet to an iron bolt; thence North 83°07' West 25.29 feet to a 2 inch diameter iron pipe in the Westerly line of River Drive; thence South 75°47'30" West 23.16 feet to the most Easterly corner and TRUE POINT OF BEGINNING of the within described tract of land:

Thence continue South 75°47'30" West 103.34 feet to a 2 inch diameter iron pipe; thence South 70°53! West 108.0 feet to a 2 inch diameter iron pipe; thence running North 19°08'20" West 181.2 feet to a point in the Southerly bank of the present existing channel or dredger cut known as the Calaveras River; thence along said Southerly bank as follows: South 48°32' West 180 feet; South 41°35' West 200 feet; South 46°00' West 175 feet; South 48°40' West 605 feet; South 52°40' West 121 feet; South 60°50' West 108.5 feet; South 49°40 West 387 feet to the Northeast corner of that certain 60 acre tract now owned by the Stockton Golf and Country Club, and described in deed from J. C. Smith Co. to R. E. Wilhost, recorded in Book "A" of Deeds, Vol. 380 at page 233, San Joaquin County Records; thence Northeasterly along the Northerly line of Rainier Avenue, as shown on Calaveras Yacht and Country Club Estates Unit No. 1 as per map filed in Book of Maps, Vol. 10, page 122, San Joaquin County Records, to the Northwest corner of Lot 21 in Block 1 of said Calaveras Yacht and Country Club Estates, Unit No. 1; thence in a general Easterly direction along the Northerly line of said Block 1 of said Calaveras Yacht and Country Club Estaves, Unit No. 1, the Northerly line of said above mentioned block Leing marked Southerly Bank of Calaveras River on said map of Calaveras Yacht and Country Club Estates, Unit No. 1, to the Northeast corner. of said Lot 1, being also the most Westerly corner of Lot 1A, in Block 37A of said Calaveras Yacht and Country Club Estates, Unit No. 2; thence along the Westerly boundary line of said Lot 1A in Block 37A of said Calaveras Yacht and Country Club Estates, Unit No. 2, as shown on the recorded map thereof, on which levee River Drive is located, as follows; North 54 42' East 30.42 feet; North 31°30' East 44.82 feet; North 16°57'50" dast 487.59 feet; North 4°05'40" East 35.93 feet to the true point of beginning.

ALENDAR PAGE	109	
PIUTE FASE	3260	

EXHIBIT "A"

W 503.944

-	
2	EXCEPTING THEREFROM a strip of land 30 feet wide lying 15 feet on
3	each side of the following described centerline:
4	CO.MENCING at said steel axle monument at the inter-
5	section of River Drive with the centerline of Wisconsin
6	Avenue; thence N 69° 34' 02" W 68,25 feet to the TRUE
7	POINT OF BEGINNING of said centerline; thence along
8	said centerline (1) S 87° 51' 30" W 148.05 feet;
9	(2) N 57° 08' 30" W 139.00 feet; (3) N 50° 08' 30" W
10	145.00 feet, and (4) N 72° 08' 30" W 150.00 feet more
11	or less to a point on the northwesterly boundary of
12	the parcel herein before described, said point being
13	the end of the herein described centerline and bearing
14	S 48° 40' W 102.20 feet from the beginning point of the

course in said northwesterlý boundary described as S 48° 40" W 605 feet, said thirty (30) foot wide strip of land for use by Reclamation District 1614 as an outfall drain.

19 ALSO EXCEPTING THEREFROM two parcels of land lying in the former 20 bed of the Calaveras River between the said northwesterly boundary 21 of the herein before described parcel and the high water mark on 22 the southerly bank of the present channel of the Calaveras River, 23 aforesaid two parcels being specifically described as follows:

24 // 25 // 26 //

27 //

15!

16

17

18

1

COURT PAPER STATE OF CALIFORNIA STD 113 (REV 6-72)

	110
CALENDAR PAGE	3261
MINUTE FAGE	

W 503.944

••

manara 11AH

I

J	EXHIBIT "A" W 503.944
1	COMMENCING at said steel axle monument at the inter-
2	contion of River Drive with the centerline of Wisconsin
3	Ameruo, thence (1) N 69° 34' 02" W 68.25 feet; (2) S 87
4	51' 30" W 148.05 feet; (3) N 57° 08' 39" W 139.00 feet;
5	(A) N 50° 08' 30" W 145.00 feet; (5) / 72° 08' 30" W
6	150 00 feet more or less to a point on said northwesterly
7 -	boundary of the herein described parcel, and (6) S 48
8	40" w 18-00 feet along said boundary to a point herein
9	designated Point "A"; thence continuing along said north-
10	westerly boundary (7) S 48° 40' W 484.80 feet; (8) S 52°
11	40' W 121.00 feet; (9) S 60° 50' W 108.50 feet, and
12	(10) S 49° 40' W 108.00 feet to a point herein designated
13	(10) S 49 40 W rooter Look Point "B"; the boundaries of said Parcel No. 1 and
14	Point "B"; the boundaries of the Parcel No. 2 being more particularly described as follows:
15	
16	PARCEL 1 BEGINNING at the point herein before designated Point "A";
17	thence the following ten courses:
18	7.460.461.000 M -245.00 feet:
19	1.54040000
20	2. 5 10 $\frac{1}{2}$ 55 69 98 feet:
- 21	3. N 50 55 05 = 83.00 feet:
22	4. 140 54 57 $-$ 40.03 feet:
23	5. N 22 20 30 2 29 98 feet:
24	6. N 62 05 15 2 27 96 feet:
25	7. 5 04 01 40 -
26	$\begin{array}{cccccccccccccccccccccccccccccccccccc$
27	9. N 55° 03' 36' W 26 05 feet;
TBARFA	111
 TPAPER OF CALIFCRISA 13 IREV 8.721	CALENDAR PAGE 3262
OSP	
	· · · · · · · · · · · · · · · · · · ·

		· · ·	
	1	EXHIBIT "A"	
	2	10. N 72° 08' 30" W 44.00 feet to the point of beginning of said Parent 4	
	3	beginning of said Parcel 1.	
	4	PARCEL 2	
	5	BEGINNING at the point herein before designated Point "B";	
) .	6	thence the following four courses:	
	7	1. S 49 [#] 40' 00" W 375.00 feet;	
	<u>8</u>	2. N 65° 27' 16" E 227.65 feet;	
	9	3. N 53° 06' 21" W 30.52 feet;	1
	10	4. N 83° 34' 07" tr	
	11	4. N 83° 34' 01" W 40.43 feet to the point of beginning of said Parcel 2.	
	12	s and set satur farcel 2.	
	13		
	14	END OF DESCRIPTION	
	15		
	il	REPARED DECEMBER A	
	17: RO	REPARED DECEMBER 29, 1981 BY TECHNICAL SERVICES UNIT,	
	18	OY MINNICK, SUPERVISOR.	
	19		
	20		
	21		
	22		
	23		
	24		
	25		
	26		
	27		
COURT PAPER			
STATE OF CALIFORI	NIA •721	· [
	**	CALENDAR RAGE	
		MINUTE PAGE 3283	

9

Sec.

••

•

EXHIBIT A-1

LAND DESCRIPTION

W 503.944

PARCEL 1

COMMENCING at that certain point designated "A" and described herein above in Exhibit "A"; thence N 48° 40' E 34.92 feet along said northwesterly boundary as described in said Exhibit "A", to the POINT OF BEGINNING; thence S 72° 08' 30" E 67.37 feet to a point on the southerly shoreline of the present channel of the Calaveras River; thence along the said shoreline the following six couffses:

- 1. N 41° 20' 00" E 51.92 feet;
- 2. N 39° 33' 22" E 145.24 feet;
- 3. N 43° 53' 02" E 131.00 feet;
- 4. N 33° 47' 00" E 94.00 feet;
- 5. N 51° 02' 59" E 68,00 feet;

6. N 45° 30' 00" E 110.00 feet to a point on the easterly line of the parcel of land described in said Exhibit "A"; thence N 19° 08' 20" W 25.00 feet along said line to the most northerly corner of said parcel; thence N 44° 30' 00" W 37.41 feet to a point on a line 60.00 feet northerly of and parallel with the said southerly shoreline of the present channel of the Călaveras River, thence along said parallel line the following six courses:

the second s	· · · · · · · · · · · · · · · · · · ·
CALENDAR PAGE	113
MINUTE PAGE	<u>3284</u>

9.	_S 45°	30'	00" W	117.80	feet; ·		
10.	S 51°	Ó2'	59" W	74,20	feet;		
11.	S 33°	47'	00" W	97.81	feet;		
12.	S 43°	53'	02" W	127.96	feet;		
13.	S 39°	33 '	22" W	146.58	feet;		
14.	S 42°	39'	22" W	77.85	feet. to	the point	of

beginning of said Parcel 1.

PARCEL 2

COMMENCING at that certain point designated "A" and described herein above in Exhibit "A"; thence the following three courses:

1. S 72° 08' 30" E 44.00 feet;

2. S 55° 03' 30" E 26.05 feet;

3. S 41° 20' 01" W 115.02 feet to the POINT OF

BEGINNING on the southerly shoreline of the present channel of the Calaveras River; thence along the said shoreline the following two courses:

4. S 60° 07' 50" W 47.28 feet;

5. S 48° 55' 00" W 38.00 feet; thence leaving said shoreline the following three courses:

6. N 22° 28' 38" E 40.03 feet;

7. N 62° 05' 13" E 29.98 feet;

8. S 84° 51' 43" E 27.96 feet to the point of beginning of said Parcel 2 .

1982	4.4.4
CALENDAR PAGE	114
MINUTE PAGE	3265

PARCEL 3

BEGINNING at that certain point designated "B" and described herein above in Exhibit "A"; thence N 86° 15' 04" W 74.79 feet to a point on a line 60.00 feet northerly of and parallel with the aforesaid southerly shoreline of the present channel of the Calaveras River; thence along said parallel line the following eight courses:

1. N 53° 29' 11" E 85.00 feet; 2. N 46° 37' 59" E 77.92 feet; 3. N 64° 39' 17" E 65.10 feet; 4. N 59° 53' 00" E 78.48 feet; N 57° 56" 00" E 112.74 feet; 5. 6. N 65° 07' 00" E 49.66 feet; N 57° 17' 00" E 88.78 feet; 7.

8. N 56° 53' 00" E 21.47 feet; thence leaving said parallel line N 48° 40' 00" E 57.84 feet to the northwesterly corner of that certain parcel of land described herein above in Exhibit "A" as exception Parcel 4; thence S 10° 52' 39" W 94.89 feet along the westerly line of said exception Parcel 1 to a point on the aforesaid southerly shoreline of the present channel of the Calaveras River; thence along said southerly shoreline the following eight courses:

9. S 56° 53' 00" W 13.02 feet; 10. S 57° 17' 00" W 93.10 feet; 11. S 65° 07' 00" W 50.00 feet;

DALENDAR PAGE	1
alligite page	3:2;6
and the second se	



12. S 57° 56' 00" W 110.00 feet;
13. S 59° 53' 00" W 82.00 feet;
14. S 64° 39' 17" W 58.08 feet;
15. S 46° 38' 00" W 72.00 feet;

16. S 29° 37' O3" E 16.00 feet; thence leaving said southerly shoreline N 83° 34" OO" W 40.43 feet to the point of beginning of said Parcel 3.

END OF DESCRIPTION

GALENDAR PAGE	116
MINUTE PAGE	3267

1 ATTACHED TO AND MADE A PART OF THE DARRAH-STATE EXCHANGE AGREEMENT

EXHIBIT "A2"

An open and unobstructed roadway easement rent free 5 for Darrah's life or ten years on and over:

6 1. The southerly thirty feet of the land described as Parcel 2 in judgment dated December 14, 1956 recorded as instrument Number 5835 in Book 1837, page 521, San Joaquin County Records, over which said 30 feet of land the judgment granted a continuous easement for purposes of ingress and egress, running with said land described as Parcel 1 therein for the period of 49 years only, and

A quitclaim to:

3

10

17

18

19

20

21

22

23

24

25

26

27

252

 Lot 1A in Block 37A, as shown on Sheet 3 of "Calaveras Yacht and County" Club Estates Unit No. 2, being a resubdivision of part of the recorded Map of Pacific Gardens" according to the official map thereof filed in Volume 10 of Maps, page 124, San Joaquin County Records. EXCEPT that portion of said lot 1, Block 37A conveyed to Stockton Yacht Club, Inc. by deed recorded October 25, 1957 in Book of Official Records, Volume 011, Page 491, San Joaquin County Records.

Said easements being continuous and appurtenant to

EXHIBIT "A 2"

CALENDAR PAGE	117
MINUTE PAGE	3268

EXHIBIT "B"

LAND DESCRIPTION

₩ 503.944

All that certain real property situate in the County of San Joaquin, State of California, described as follows:

A portion of the northeast qualler of Section 6, Township 1 North, Range 6 East, Mount Diablo Base and Meridian, in the County of San Joaquin, State of Colifornia, described as follows:

That certain island which was land cut off from the Sargent Barnhart tract about 1898 or 1900, lying downstream in the Galaveras River from the easterly boundary line of the Stockton Calaveras and upstream from the westerly boundary line of Stockton Golf and Country Club extended northerly to intersect the said Stockton Golf and Country Club extended northerly to intersect said Calaveras River; said island being bound of the Calaveras River, and lying generally between the old J. C. Smith tract, the portion now owned by the Stockton Golf and Country Club and the Sargent Barnhart tract.

END OF DESCRIPTION

THIS DESCRIPTION PREPARED BY OTHERS AND REVIEWED BY TECHNICAL SERVICES UNIT, ROY MINNICK, SUPERVISOR.

PALENDAR PAGE	118
WHE PAGE	3269

ATTACHED TO AND MADE A PART OF THE DARRAH-STATE EXCHANGE. AGREEMENT

1

2

3

4

13

14

15

16

17

18

19

20

21

22

23

24

25

26

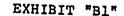
27

APER CALIFORNIA (REV 8.73

EXHIBIT "B1"

QUITCLAIM TO STATE

DARRAH will grant to STATE without warranting that Title Insurance will be written thereon DARRAH'S prescriptive 5 upland right of access to DARRAH ISLAND, via the existing small road running from the San Joaquin County maintained 6 road known as River Drive down the bank of the Calaveras River to the water's edge opposite said DARRAH ISLAND. Said River 7 Drive runs near the northerly boundary and through the land owned by the Stockton Golf and Country Club. DARRAH'S access 8 easement road runs through and across land more specifically known as Parcel #109-020-06, San Joaquin County Assessor's 9 Map, a copy of which Assessor's map is attached. DARRAH ISLAND is shown as Assessor's Parcel No. 2 and is shown as being sur-10 rounded by the Calaveras River on said Assessor's map. The 11 land of the Stockton Golf and Country Club is shown as Parcel S on said Assessor's map, attached. 12



CALENDAR PAGE	
NIAUTS FAGE	3

EXHIBIT "B2"

W 503.944

QUITCLAIM TO STATE

Two parcels of land in San Joaquin County described as follows:

A strip of land 30 feet wide lying 15 feet on each side of the following described centerline:

1.

COMMENCING at said steel axle monument at the intersection of River Drive with the centerline of Wisconsin Avenue; thence N 69 degrees 34' 02" W 68.25 feet to the TRUE POINT OF BEGINNING of said centerline; thence along said centerline (1) S 87 degrees 51' 30" W 148.05 feet; (2) N 57 degrees 08' 30" W 139.00 feet; (3) N 50 degrees 08' 30" W 145.00 feet, and (4) N 72 degrees 08' 30" W 150.00 feet more or less to a point on the northwesterly boundary of the parcel herein before described, said point being the end of the herein described centerline and bearing S 48 degrees 40' W 102.20 feet from the beginning point of the course in said northwesterly boundary described as S 48 degrees 40" W 605 feet, said thirty (30) foot wide strip of land for use by Reclamation District 1614 as an outfall drain.

Two parcels of land lying in the former bed of the Calaveras 2. River between the said northwesterly boundary of the herein before described parcel and the high water mark on the southerly bank of the present channel of the Calaveras River, aforesaid two parcels being specifically described as follows:

ALUNDAR PAGE	_ 120
indute page	3271
	and the second s

	1 EXHIBIT "B2" W 503.944
	2 COMMENCING at said steel axle monument at the inter-
	3 section of River Drive with the centerline of Wisconsin
	4 Avenue; thence (1) N 69° 34' 02" W 68.25 feet; (2) S 87°
	5 51' 30" W 148.05 feet; (3) N 57° 08' 30" W 139.00 feet;
	6 (4) N 50° 08' 30" W 145.00 feet; (5) N 72° 08' 30" W
	7 150.00 feet more or less to a point on said northwesterly
ł	boundary of the herein described parcel, and (6) S 48°
5	40" W 18.00 feet along said boundary to a point herein
10	
11	
12	
13	
14	
15	
16	
17	BEGINNING at the point herein before designated Point "A";
18	
19	
20	
21	3. N 56° 53' 05" E 69.98 feet;
(22)	4. N 48° 54' 59" E 83.00 feet;
23	5. N 22° 28' 38" E 40.03 feet;
24	6. N 62° 05' 13" E 29.98 feet;
25	7. S 84° 51' 43" E 27.96 feet;
26	8. N 41° 20' 01" E 115.02 feet;
27	
	9. N 55° 03′ 30″ W 26.05 feet;
COURT PAPER SYATE OF CALIFORNIA STD 113 INEY 6-72-	
OSP	CALENDAR PAGE 12
43	MINUTE PAGE 3212

.

	EXHIBIT "B2" W 503.944
1	10. N 72° 08' 30" W 44.00 feet to the point of
2	
3	beginning of said Parcel 1.
4	PARCEL 2 BEGINNING at the point herein before designated Point "B";
5	
6	thence the following four courses:
7	1. § 49° 40' 00" W 175.00 feet;
8	2. N 65° 27' 16" E 217.65 feet;
9	3 N 53° 06' 21" W 30.52 feet;
10	4. N 83° 34' 01" W 40.43 feet to the point of
11	beginning of said Parcel 2.
12	
13	END OF DESCRIPTION
14	
15	
16	PREPARED DECEMBER 29, 1981 BY TECHNICAL SERVICES UNIT,
. 17	ROY MINNICK, SUPERVISOR.
18	×
19	
, 20	
21	
22	
23	
24	
25	
26	
27	
COURT PAPER STATE OF CALIFORNIA STD 113 diev 0.721	
	MINUTE PAGE 3273

EXHIBIT "B-3" LAND DESCRIPTION

W 503.944

COMMENCING at the most northerly corner of the parcel of land described herein above in Exhibit "A"; thence N 44° 30' 00" W 37.41 feet to the POINT OF BEGINNING on a line 60.00 feet northerly of and parallel with the southerly shoreline of the present channel of the Calaveras River; thence N 44 30' 00" W 173.00 feet to a point on the northerly shoreline of the present channel of the Calaveras River; thence along said northerly shoreline the following seventeen courses:

1.	S 28	- 54'	00" W	140.00 feet;
2.	S 12	: 08'	00" W	78.00 feet;
3.	S 27	58'	00" W	83.00 feet;
4.	S 34°	22'	00" W	117.00 feet;
5.	\$ 47°	20'	00" W	78.00 feet;
6.	\$ 51	Ó9'	00" W	52.00 feet;
7.	S 44*	43'	16" W	177.23 feet;
8.	S⊸48°	33' (00" W	95.00 feet;
Ş.	S 50°	27' (00" W	103.00 feet;
10.	S 54°	06' (00" W	128.00 feet;
11.	S 57°	15' (00" W	121.00 feet;
12.	S 54°	45' (00" W	88.00 feet;
13.	S 60°	10' 0	10" W	80.00 feet;
14.	S 53°	55° 0	0" W	137.00 feet;
15.	S 58°	58' N	0" V	129.00 feet;
16.	S 60^	42' O	0" W	122.00 feet;

CALENDÀR PAGE	123	
MINUTE PAGE	3274	

17. S 61° 55' 00" W 44.00 feet; thence leaving said northerly shoreline S 30° 24' 00" E 150.00 feet to the said southerly shoreline of the present channel of the Calaveras River; thence along said southerly shoreline the following two courses:

113. N 59° 36' 00" E 46.00 feet;

19. N 65° 35' 00" E 58.00 feet to a point on the northerly line of that certain parcel of land described in said Exhibit "A"; thence N 49° 40' 00" E 175.00 feet along ' said northerly line to the most northerly commer of that certain parcel of land described herein above in Exhibit "A" as exception Parcel 2; thence N 86° 15' 04" W 74.79 feet to a point on a line 60.00 feet northerly of and parallel with the said southerly shoreline of the present channel of the Calaveras River; thence along said parallel line the following eight courses:

20. N 53° 29' 11" E 85.00 feet; 21. N 46° 38' 00" E 77.92 feet; 22. N 64° 39' 17" E 65.10 feet; 23. N 59° 53' 00" E 78.48 feet; 24. N 57° 56' 00" E 112.75 feet; N 65° 07' 00" E 25. 49.66 feet; N 57° 17' 00" E 26. 88.78 feet;

27. N 56° 53' 00" E 21.47 feet, to a point on the northerly line of that certain parcel of land described in

CALENDAR PAGE	12
MINUTE PAGE	327

said Exhibit "A"; thence along said northerly line N 48" 40' 00" E 337.77 feet to a point on a line 60.00 feet northerly of and parallel with the said southerly shoreline of the present channel of Calaveras River; thence along said parallel line the following six courses:

28. N 42° 39' 22" E 77.85 feet;
29. N 39° 33' 22" E 146.58 feet;
30. N 43° 53' 02" E 127.97 feet;
31. N 33° 47' 00" E 97.81 fe;
32. N 51° 02' 59" E 74.20 feet;

33. N 45° 30' 00" E 117.80 feet to the point of beginning.

END OF DESCRIPTION

CÁI ENDAN PAGE	125
Minuté Page	3276

ATTACHED TO AND MADE A PART OF THE DARRAH-STATE EXCHANGE AGREEMENT


EXHIBIT "C" LAND DESCRIPTION

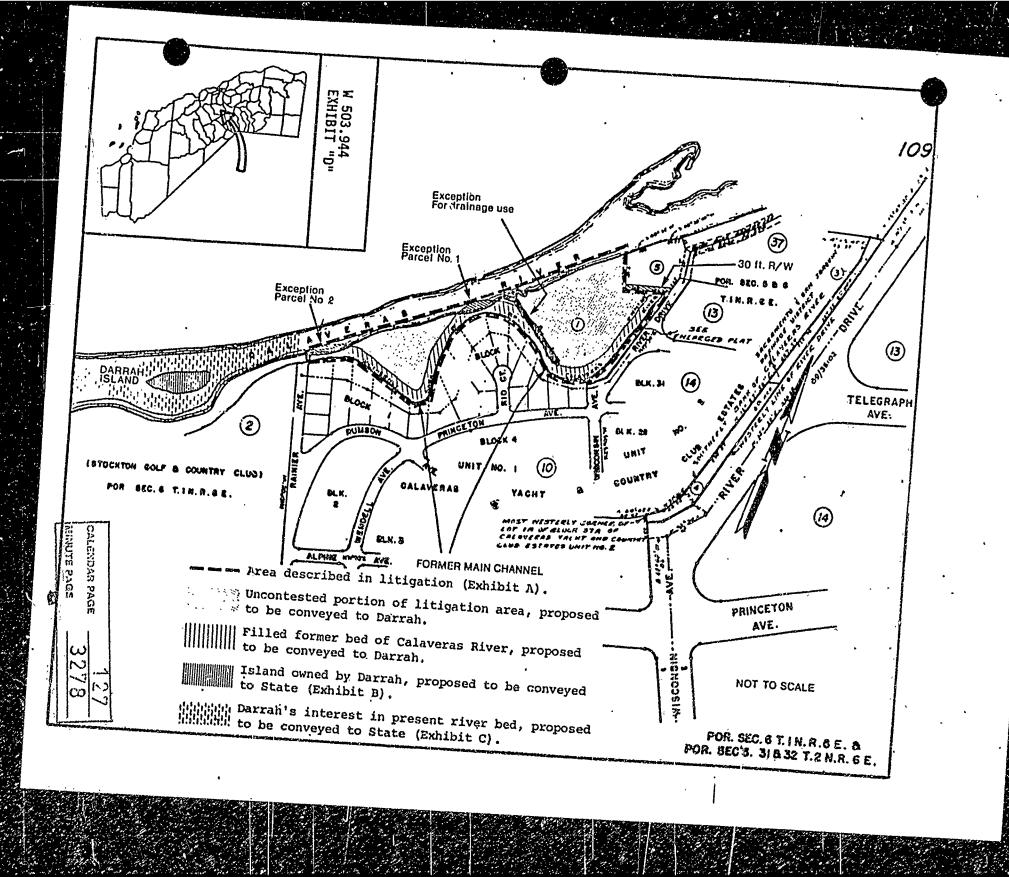
A portion of land situated in Section 6, TlN, R6E, MDM and Section 31, T2N, R6E, MDM, San Joaquin County, State of California, being more particularly described as follows:

All that portion of the present channel of the Calaveras River lying upstream easterly from the westerly boundarly line and westerly downstream from the easterly boundary line of the Stockton Golf and Country Club extended northerly through and across said Calaveras River, as said boundary lines are described in a deed from J.C. Smith Co. to R.E. Wilhoit recorded in Book A of deeds, Volumd 380, page 233, San Joaquin County Records.

EXCEPT any portions thereof that are used in connection with Darrah Lands described in Exhibit "A" above or are littoral thereto.

END OF DESCRIPTION





ų.,

