MINUTE ITEN

This Calendar Item No. <u>C5</u>
was approved as Minute Item
No. <u>5</u> by the State Lands
Commission by a vote of <u>3</u>
to <u>0</u> at its <u>4/27/82</u>
meeting.

CALENDAR ITEM

C 0 3

4/22/82 W 22929 Lane PRC 6138

GENERAL PERMIT - PROTECTIVE STRUCTURE AND RECREATIONAL USE

APPLICANT:

Leroy B. and Ola A. Brown

4465 Garden Highway

Sacramento, California 95837

AREA, TYPE LAND AND LOCATION:

A 0.26-acre parcel of tide and submerged

land located in the Sacramento River, Sacramento

County.

LAND USE:

Bank protection and stabilization; use

and maintenance of a recreational pier.

TERMS OF PROPOSED PERMIT:

Initial period: Ten years from April 1,

1982.

CONSIDERATION:

Protective structure - public benefit with the State reserving the right at any time to set a monetary rental if the Commission finds such action to be in the State's best interest; recreational use, rent free

pursuant to P.R.C. Section 6503.5.

BASIS FOR CONSIDERATION:

Pursuant to 2 Cal. Adm. Code 2003.

PREREQUISITE TERMS, FEES AND EXPENSES:

Applicant is owner of upland.

Filing fee and processing costs have been

received.

STATUTORY AND OTHER REFERENCES:

A. P.R.C.: Div. 6, Parts 1 and 2; Div. 13.

B. Cal. Adm. Code: Title 2, Div. 3; Title 14,

Div. 6.

AB 884:

2/17/83.

A 3

S 1

-1-

CALENDAR PAGE

16 69

MINUTE PAGE

# CALENDAR ITEM NO. C 0 5 (CONTD)

### OTHER PERTINENT INFORMATION:

- The applicant proposes to place approximately 2,000 cubic yards of riprap material on the left bank of the Sacramento River, in addition to the existing 1,000 cubic yards of riprap in place for stabilization. Staff feels that bank protection at this location will be of mutual benefit to both the applicant and the public. The placement will give additional protection at no cost to the public.
- The annual rental value of the site is estimated to be \$1,000.
- 3. This project is exempt from CEQA because it is within the purview of 14 Cal. Adm. Code Section 15103, which exempts construction of new small facilities or structures, and Section 15104, which exempts minor alteration of land and water.
- 4. The project is situated on lands identified as possessing significant environmental values pursuant to P.R.C. 6370.1, and is classified in use category "B" which authorizes Limited Use. The project as proposed will not have a significant effect upon the identified environmental values.

#### APPROVALS OBTAINED:

United States Corps of Engineers and the State Reclamation Board.

FURTHER APPROVALS REQUIRED:

EXHIBITS:

A. Land Description.

B. Location Map.

IT IS RECOMMENDED THAT THE COMMISSION:

1. DETERMINE THAT AN ENVIRONMENTAL DOCUMENT HAS NOT BEEN PREPARED FOR THIS ACTIVITY AS SUCH DOCUMENT IS NOT

CALENDAR PAGE 17 870 MINUTE PAGE

## CALENDAR ITEM NG. C 0 5 (CONTD)

REQUIRED UNDER THE PROVISIONS OF P.R.C. 21084, 14 CAL. ADM. CODE 15100 ET SEQ., AND FIND THAT THE PROJECT IS CONSISTENT WITH ITS USE CLASSIFICATION.

AUTHORIZE ISSUANCE TO LEROY B. AND OLA A. BROWN OF A TEN-YEAR GENERAL PERMIT - PROTECTIVE STRUCTURE AND RECREATIONAL USE, FROM APRIL 1, 1982; IN CONSIDERATION OF THE PUBLIC BENEFIT, FOR BANK PROTECTION AND STABILIZATION, WITH THE STATE RESERVING THE RIGHT AT ANY TIME TO SET A MONETARY RENTAL IF THE COMMISSION FINDS SUCH ACTION TO BE IN THE STATE'S BEST INTEREST; CONSIDERATION FOR THE RECREATIONAL USE (A PIER) IS RENT FREE PURSUANT TO P.R.C. SECTION 6503.5) ON THE LAND DESCRIBED ON EXHIBIT "A" ATTACHED AND BY REFERENCE MADE A PART HEREOF.

-3-

CALENDAR PAGE 871

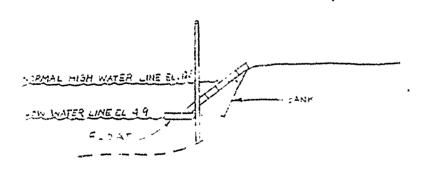
ASSESSOR'S
PARCEL NO.
225-102-34

TOP OF BANK

ORDINARY HIGH INSTER EL. 12.3

EXISTING DOLPHINS

PLAN
SCACE 12:= 30'
NOTE DOCK TO BE SUPPORTED
OF FOAM



ELEVATION NO BOALE

EXHIBIT "A-1" W 22929

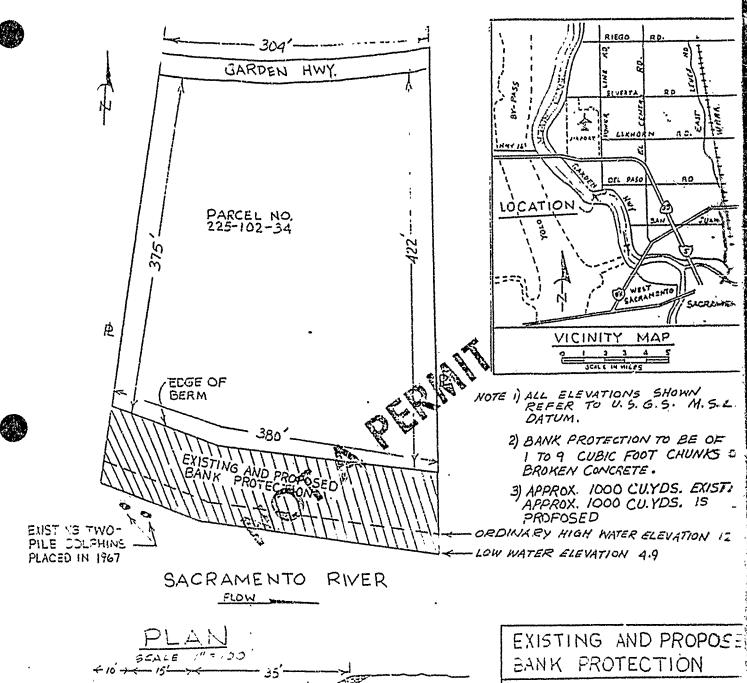
### PROPOSED FLOAT

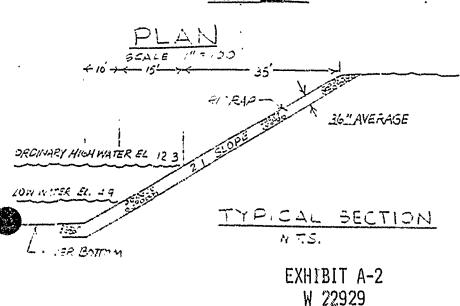
Location . Assessor's Parcel No. 225-102-34
Sacramento County

Application by:

Leroy B. Brown 4465 Garden Highwa Sacramento, Calif.

C CELENDAR PAGFEITH 8721





Location Assessor's Parcel No 225-102-34

Sacramento Cour-

Application by:

Leroy B. Brown 4465 Garden Highwa Sacramento, Calif.

Date: 9 November 1981

Fheet. | OF 2

calendar page 20 873 minute page

