	MINUTE ITEM				
٦	his Calend at Item No.	C12			
Ň		↑ Item			
C	on	CALENDAR ITEM			
m	leeting. at its 4/200	79	4/79		
		C12.	W 21872 Atkins		
		PUBLIC AGENCY PERMIT RIGHT-OF-WAY USE	PRC 5656		
	APPLICANT:	City of Huntington Beach Public Works Department 2000 Main Street Huntington Beach, California Attn: Stan Farber	92648		
	AREA, TYPE LAND	AND LOCATION: Two strips, one 15' wide and on totalling approximately .26 ac and submerged land in the City Beach, Orange Count".	res of tide		
	LAND USE:	Right-of-way for a 12" water 1	ine.		
	TERMS OF PROPOSED PERMIT:				
,		Initial period: 49 years fro 1979.	m February 1,		
	CONSIDERATION:	The public benefit, with the S the right at any time to set a rental if the Commission finds to be in the State's best inte	monetary such action		
	PREREQUISITE TE	RMS, FEES AND EXTENSES: Applicant is permittee of upla	nd.		
		Processing costs have been rece	ived.		
	STATUTORY AND O	THER REFERENCES: A. P.R.C.: Div. 6, Parts 1 &	2.		
		B. Cal. Adm. Code: Title 2,	Div. 3.		
	OTHER PERTINENT	<pre>INFORMATION: 1. The annual rental value of is estimated to be \$200.</pre>	the site		
,					
50					
		-1-	CALENDAR PAGE		

5

- 10 C C

5-5

ñ,

1

Æ

1.

CALENDAR PAGE 039 MINUTE PAGE 684

CALENDAR ITEM NO. C12 (CONTD)

- A negative declaration was prepared by the City of Huntington Beach, pursuant to CEQA and implementing regulations. A notice of determination has been received.
- 3. This project is situated on State land identified as possessing significant values pursuant to P.R.C. 6370.1, and is classified in a use category, Class B, which authorizes Limited Use.

Staff has coordinated this project with those agencies and organizations who nominated the site as containing significant environmental values. They have found this project to be compatible with their nomination.

 This project is within Coastal Zone jurisdiction, and a permit has been issued by the Coastal Zone Commission.

APPROVALS OBTAINED:

United States Army Corps of Engineers, Regional Water Quality Control Board, Coastal Commission, Huntington Beach Planning Commission, United States Fish and Wildlife Service, California Department of Fish and Game.

FURTHER APPROVALS REQUIRED: None.

EXHIBITS: A. Project Map. B. Location Map. C. Negative Declaration.

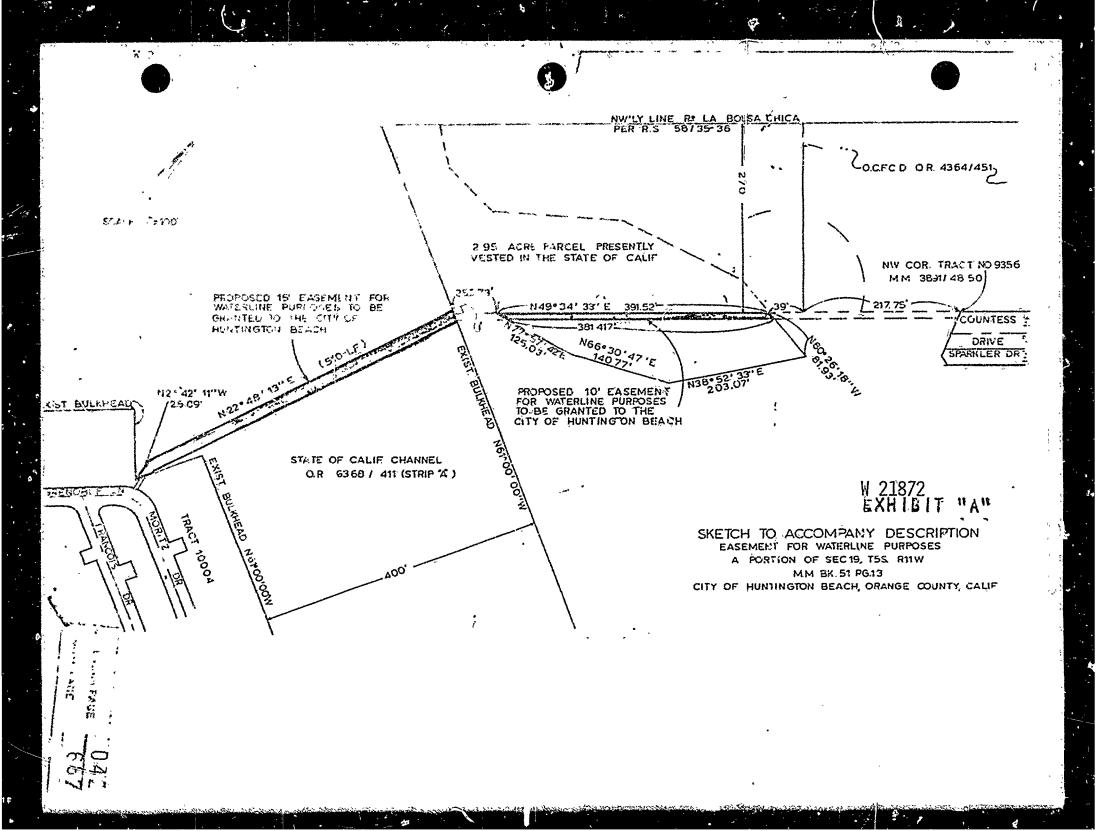
- IT IS RECOMMENDED THAT THE COMMISSION:
- 1. DETERMINE THAT AN EIR HAS NOT BEEN PREPARED FOR THIS PROJECT BUT THAT A NEGATIVE DECLARATION HAS BEEN PREPARED 37 THE CITY OF HUNTINGTON BEACH, ON APRIL 3, 1978.

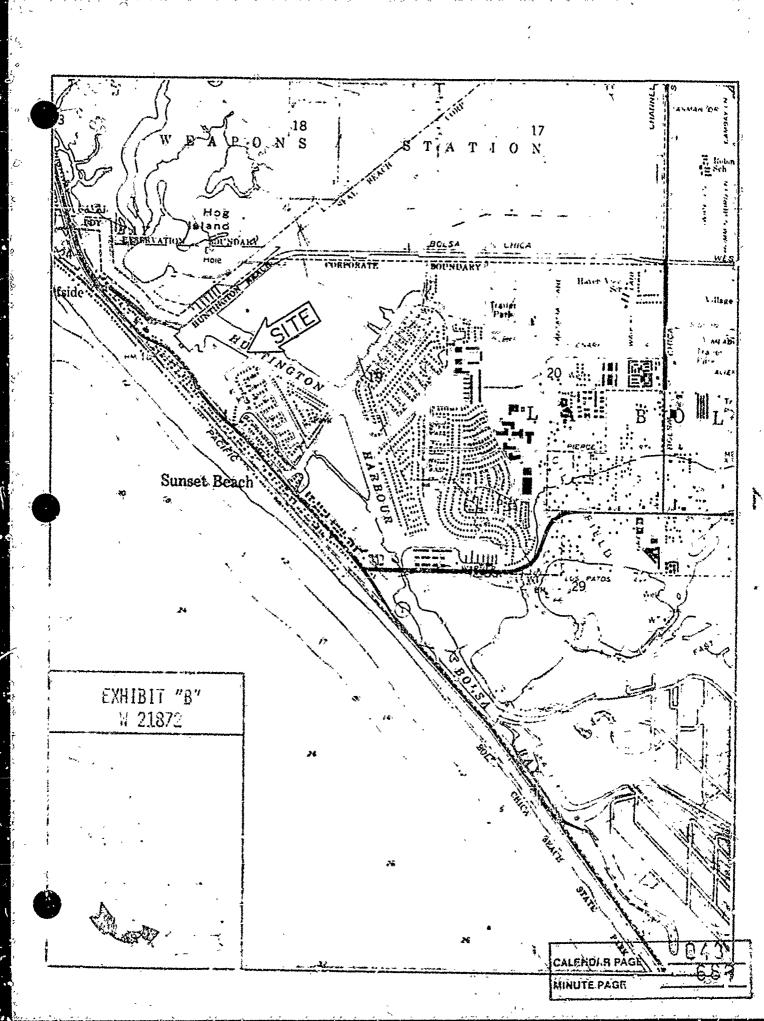
CALENDAR FAGE	07.5
MINUTE PAGE	685

CALENDAR ITEM NO. C12. (CONTD)

- 2. CERTIFY THAT THE COMMISSION HAS REVIEWED AND CONSIDERED THE INFORMATION CONTAINED IN THE NEGATIVE DECLARATION.
- 3. DETERMINE THAT THE PROJECT WILL NOT HAVE A SIGNIFICANT EFFECT ON THE ENVIRONMENT.
- 4. DETERMINE THAT THE PROJECT IS CONSISTENT WITH THE PROVISIONS OF ARTICLE 6.5, OF TITLE 2, OF THE CAL. ADM. CODE.
- >. FIND THAT GRANTING OF THE PERMIT WILL HAVE NO SIGNIFICANT EFFECT UPON ENVIRONMENTAL CHARACTERISTICS IDENTIFIED PURSUANT TO SECTION 6370.1, OF THE P.R.C.
- 6. AUTHORIZE ISSUANCE TO THE CITY OF HUNTINGTON BEACH OF A 49-YEAR PUBLIC AGENCY PERMIT - RIGHT-OF-WAY USE FROM FEBRUARY 1, 1979; IN CONSIDERATION OF THE PUBLIC BENEFIT, WITH THE STATE RESERVING THE RIGHT AT ANY TIME TO SET A MONETARY RENTAL IF THE COMMISSION FINDS SUCH ACTION TO BE IN THE STATE'S BEST INTEREST; FOR A 12" WATER LINE ON THE LAND SHOWN ON EXHIBIT "A" ATTACHED AND BY REFERENCE MADE A PART HEREOF.

1			
CALENDAR PAGE	041		
MINUTE PAGE	686		





in Colorban

Service Service

EXHIBIT C

W 21872

ENVIRONMENTAL CLEARANCE REPORT

CITY OF HUNTINGTON BEACH, CALIFORNIA

APPLICANT: City of Muntington Beach Dept of Public Works

ADDRESS: p.O. Box 190, Huntington Beach, CA 92648

PROJECT TITLE: Harbor Channel water Line ND 78-36

PROJECT DESCRIPTION: Construction of 12" waterline across Habor Channel

in Sunset Beach area

PROJECT LOCATION: Northeast side of Pacific Coast Highway approximately 4700

foot north of Warner Avenue in Harbor Channel between Tract 1000- and Tract 8718

An initial study has been conducted by the City of Huntington Beach Department of Planning and Environmental Resources. The initial study consisted of a review of the Environmental Information Form submitted by the project sponsor and is supported by adequate data to support the findings stated below. Based on the initial study it has been fourd:

EIR REQUIRED

olongive Goagive Blolaration The the proposed project <u>may</u> have a significant effect on the environment, and, therefore, an Environmental Impact Report must be prepared. The EIR is to be prepared by ______ a designated Consultant or ______ the Planning Staff.


The proposed project will not have a significant effect on the environment. Therefore, it is recommended that no Environmental Impact Report be required for this project.

Any comments on the Tentative Negative Declaration shall be submitted to the City of Huntington Beach Department of Planning and Environmental Resources for reply and inclusion in the report to the discretionary body. All comments and/or information pertaining to the Tentative Negative Declaration should be filed in writing with the Department of Planning and Environmental Resources no later than 5:00 p.m. on the tenth day following the posting of this document.

- C Burner

istant Planner

<u>4-13</u>, 19<u>78</u> DATE OF POSTING



TITLE:

υ.